

GIS Dataset of Air Quality Management Areas

2012 Update



Report for Defra and the Devolved Administrations

Unrestricted AEAT/ENV/R/3263 ED46644 Issue Number 1 Date 28/03/2012





Llywodraeth Cymru Welsh Government





Customer:

The Department for Environment, Food and Rural Affairs, Welsh Assembly Government, the Scottish Government and the Department of the Environment for Northern Ireland

Customer reference:

AQ0634

Confidentiality, copyright & reproduction:

© Copyright Defra

This report is the Copyright of Defra and has been prepared by AEA Technology plc under contract to Defra dated 06/07/2010. The contents of this report may not be reproduced in whole or in part, nor passed to any organisation or person without the specific prior written permission of Defra. AEA Technology plc accepts no liability whatsoever to any third party for any loss or damage arising from any interpretation or use of the information contained in this report, or reliance on any views expressed therein.

Contact:

Justin Lingard AEA Technology plc Gemini Building, Harwell, Didcot, OX11 0QR t: 0870 190 6756 f: 0870 190 4850 e: Justin.Lingard@aeat.co.uk AEA is a business name of AEA Technology plc AEA is certificated to ISO9001 and ISO14001

Author:

Rebecca King and Justin Lingard

Approved By:

John Stedman

Date:

28 March 2012

Signed:

Soh Stednon.

AEA reference:

AEAT/ENV/R/3263

Ref: ED46644 -Issue Number 1

W:\aqma_mapping\2012update\report\2012 Updated GIS Dataset of Air Quality Management Areas_final.docx

Executive summary

This report presents and describes the compilation of the 2012 updated Geographical Information Systems (GIS) dataset of Air Quality Management Area (AQMA) boundaries in the UK. This new dataset includes information on changes to AQMA boundaries up to December 2011.

This dataset is compiled annually and updated on behalf of Defra and the Devolved Administrations by AEA under the UK Ambient Air Quality Assessments Contract (AAQA, AQ0634).

The information contained within the Bureau Veritas-Transport & Travel Research Ltd. AQMA archive database was used to derive a list of Local Authorities who had declared, amended or revoked AQMAs since the 2011 update (Lingard and Cooke, 2011). **42 Local Authorities** declared new AQMAs or made amendments to existing AQMAs in 2011 and **14 Local Authorities** revoked some or all of their AQMAs. These Local Authorities were contacted to request a GIS dataset describing the location and boundary of their AQMA(s). Different methods were then used to process the data received from local authorities. Maps showing the locations of the AQMAs in the UK in 2011 are presented in this report.

The Appendices to this report contain the details of the methodology used to compile the dataset in 2012 and attribute information (AQMA_ID, Local Authority name and AQMA title) for each UK AQMA in 2011. Compilation of an updated dataset is recommended next year.

1

Table of contents

| 4 | 2012 |
|---|------|
| | 1.1 |
| | 1.2 |
| 5 | 1.3 |
| | 1.4 |
| | 1.3 |

Appendices

| Appendix 1 | 2011 UK AQMA attribute information |
|------------|-------------------------------------|
| Appendix 2 | Methodology, AQMA metadata and maps |

1 2012 Update

1.1 Overview

This report presents and describes the compilation of the 2012 updated GIS dataset of Air Quality Management Area (AQMA) boundaries in the UK. This dataset is compiled annually and updated on behalf of Defra and the Devolved Administrations by AEA as part of the UK Ambient Air Quality Assessments Contract (AAQA, AQ0634). This new dataset includes information on changes to AQMA boundaries up to December 2011.

The previous dataset, the 2011 updated GIS dataset, as described in the 2011 report (Lingard and Cooke, 2011)¹ was also compiled and updated on behalf of Defra and the Devolved Administrations by AEA as part of the UK AAQA Contract. That dataset included the information on changes to AQMA boundaries up to December 2010. Before the 2008 GIS updated dataset, the previous datasets were compiled as part of the Neighbourhood Statistics on Ambient Air Quality Contract (RMP/2035).

Previous datasets have been used for a variety of Defra studies assessing compliance with EU legislation and public exposure to poor air quality. There is an on-going need for the dataset to be maintained and updated to reflect changes in AQMA declarations each year.

The 2008-11 datasets are available from Defra's GIS unit by contacting Carol Hrynkiewicz (Carol.Hrynkiewicz@defra.gsi.gov.uk). The GIS datasets can be opened and viewed using specialised GIS software. The dataset is also available in Published Map document Format (PMF). The PMF form of the GIS dataset can also be opened and viewed in ArcReader (http://www.esri.com/software/arcgis/arcreader/index.html), a free, easy-to-use desktop mapping application that allows users to view, explore, and print maps. The datasets for 2005-07 are available through the Office of National Statistics Neighbourhood Statistics website (http://www.neighbourhood.statistics.gov.uk/ – select 'Topics – Download and select tables' and navigate to 'Physical Environment' to find the AQMA dataset).

Changes to the UK AQMAs are described in this report and maps showing the locations of the AQMAs in the UK in 2011 are provided. A list of all UK AQMAs in 2011 and details of the methodology applied to compile the dataset are provided in the Appendices of this report.

1.2 Dataset copyright

The AQMAs that have been digitized using the OS raster maps retain the OS copyright inherent to the raster maps (© Crown copyright. All rights reserved Defra, Licence number 100022861 [2012]). Defra's GIS division will distribute this dataset and provide a user license for Ordnance Survey derived data, which explains the limitations of its use. The text in the License agreement reads: "You may only use the Data for your own internal business use that is use of Data for the internal administration and operation of your business and not for any commercial purpose, and not for financial profit or gain. Financial gain would include any profit whether direct or indirect, or benefit from the use or publication of the Data in any form".

¹ Lingard, J.J.N., and Cooke, S.L.: 2011 Updated GIS Dataset of Air Quality Management Areas. AEA Report number AEAT/ENV/R/3161, 2011. http://uk-air.defra.gov.uk/reports/cat09/1202160916 2011 Updated GIS Dataset of Air Quality Management Areas final.pdf

1.3 Data gaps and future updates

All the Local Authorities contacted in 2012 as part of this work responded and provided sufficient data to enable generation of GIS data describing the extent and location of the AQMA(s) within their boundaries.

Compilation of an updated dataset is recommended next year.

1.4 Maps

The information contained within the Bureau Veritas-Transport & Travel Research Ltd. AQMA archive database (Girnary, 2012)² was used to derive a list of local authorities in which the AQMAs had changed in some way since the preparation of the 2011 update (Lingard and Cooke, 2011).

42 Local Authorities declared new AQMAs or made amendments to existing AQMAs in 2011 and **14 Local Authorities** revoked some or all of their AQMAs. These Local Authorities were contacted to request a GIS dataset describing the location and boundary of their AQMA(s). Table 1 provides a list of Local Authorities who declared AQMAs or amended existing AQMAs in 2011. Table 2 provides a list of Local Authorities who revoked some or all their AQMAs in 2011.

| Local Authority | AQMA ID(s) |
|--|------------|
| Aberdeen City Council | 1, 684 |
| Bracknell Forest Borough Council | 677, 678 |
| Bromsgrove District Council | 1372 |
| Cardiff County Council | 846 |
| Carmarthenshire County Council | 1479 |
| Castlereagh Borough Council | 679 |
| Cheltenham Borough Council | 1480 |
| Cheshire East Council | 1362, 1478 |
| Cheshire West and Chester Council | 844 |
| Derry City Council | 1481, 1482 |
| Durham County Council | 688 |
| East Devon District Council | 1363 |
| East Dunbartonshire Council | 691 |
| Epping Forest District Council | 847 |
| Exeter City Council | 290 |
| Falkirk Council | 845 |
| Fife Council | 1364 |
| Gedling Borough Council | 680 |
| Halton Borough Council | 1365, 1367 |
| Horsham District Council | 1368 |
| Ipswich Borough Council | 681 |
| King's Lynn and West Norfolk Borough Council | 1493 |
| Newport City Council | 849, 850 |
| North Devon District Council | 851 |
| North Lanarkshire Council | 852, 853 |
| Norwich City Council | 1494 |

² Girnary, S., Personal communication, 2012.

| Local Authority | AQMA ID(s) |
|--|------------|
| Pendle Borough Council | 689 |
| Poole Borough Council | 1361 |
| Reigate and Banstead Borough Council | 692, 693 |
| Ribble Valley Borough Council | 675 |
| Rushcliffe Borough Council | 857 |
| South Kesteven District Council | 854 |
| South Staffordshire District Council | 1495 |
| St Helens Metropolitan Borough Council | 1483, 1484 |
| Stoke-on-Trent City Council | 855 |
| Swale Borough Council | 687 |
| Tunbridge Wells Borough Council | 399 |
| Warrington Borough Council | 856 |
| West Berkshire Council | 1477 |
| West Dorset District Council | 1371 |
| West Lothian Council | 676 |
| Wiltshire Council | 690, 1486 |

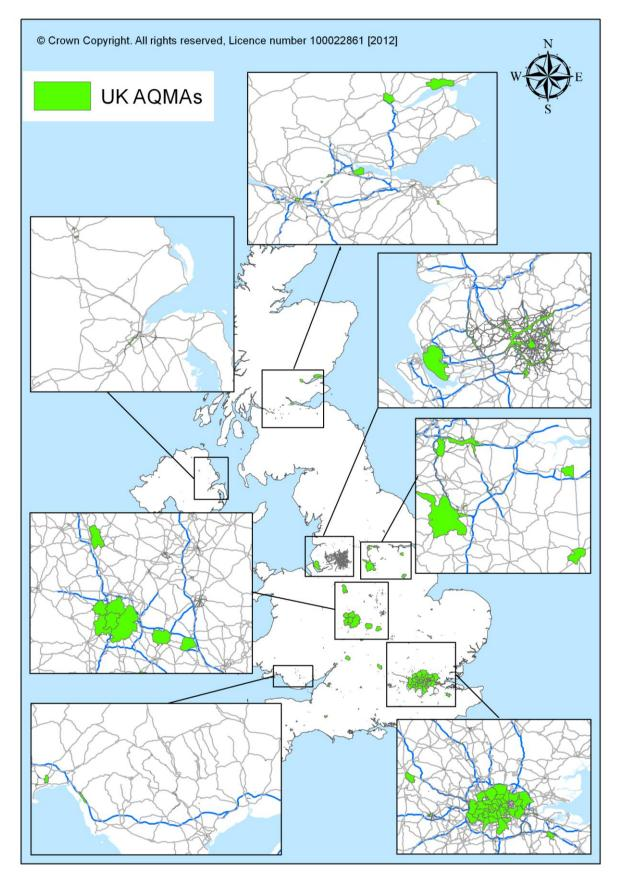
Table 1 (cont.)AQMAs declared or amended in 2011.

Table 2AQMAs revoked in 2011.

| Local Authority | AQMA ID(s) |
|--|--|
| Antrim Borough Council | 252 |
| Ballymoney Borough Council | 360 |
| Breckland District Council | 302 |
| Broadland District Council | 570 |
| Cheltenham Borough Council | 586 |
| Cheshire West and Chester Council | 615 |
| Epping Forest District Council | 526 |
| Plymouth City Council | 355 |
| Portsmouth City Council | 329, 330, 331, 332, 333, 336, 338, 341 |
| Rotherham Metropolitan Borough Council | 219, 260 |
| Rushmoor Borough Council | 261 |
| South Kesteven District Council | 123, 124, 125 |
| South Staffordshire District Council | 433 |
| Stoke-on-Trent City Council | 126 |

Figure 1.1 shows the location of all the AQMAs in the UK. The insert maps in Figure 1.1 show the location of AQMAs around the major urban conurbations of the UK (clockwise from top right): Edinburgh-Glasgow, Liverpool-Manchester, Leeds-Sheffield, London, Swansea-Cardiff, Birmingham, and Belfast. Detailed maps showing the locations of the UK AQMAs in 2011 are shown Figure 1.2 to Figure 1.9. The AQMA_IDs of each AQMA within the mapped area are shown on each Figure. Appendix 1 provides a look-up table containing further attribute information, e.g., Local Authority name, and AQMA title.

Figure 1.1 Map showing all UK AQMAs.



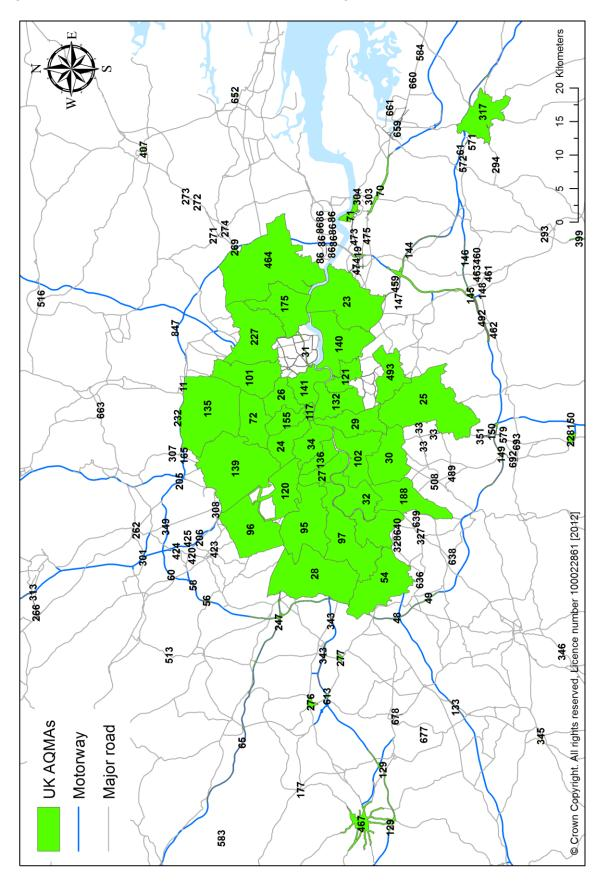




Figure 1.3 AQMAs of Liverpool, Blackburn, Cheshire East, Cheshire West & Chester, Preston, South Ribble, Ribble Valley, Warrington, Burnley, Calderdale, Sefton, St. Helens, Halton and the Greater Manchester area.

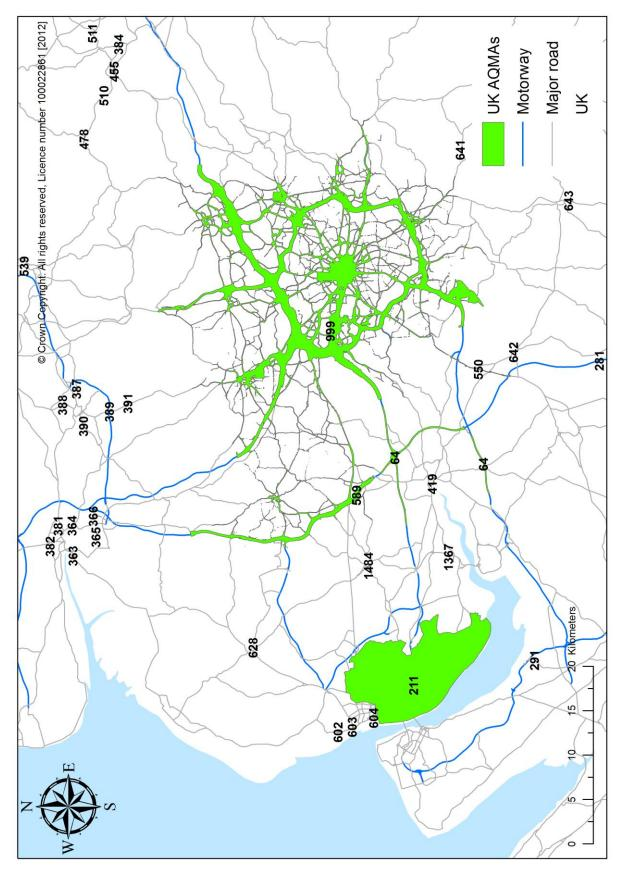


Figure 1.4 AQMAs of Birmingham, Sandwell, Walsall, Warwick, Lichfield, Cannock Chase, Dudley, North Warwickshire, Wolverhampton, South Staffordshire, Wyre Forest, Coventry, Rugby, Stratford-on-Avon, Nuneaton, Harborough and Bromsgrove.

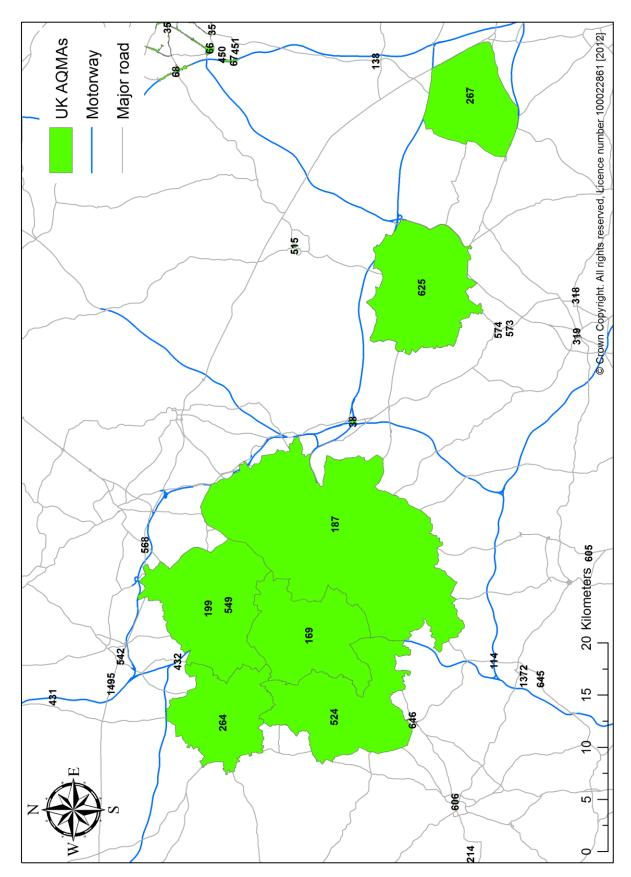


Figure 1.5 AQMAs of Bristol, Cardiff, Neath Port Talbot, Swansea, Caerphilly, Taunton, Rhondda-Cynon-Taff, Bath and North East Somerset, South Somerset, Wiltshire, Monmouthshire and Newport.

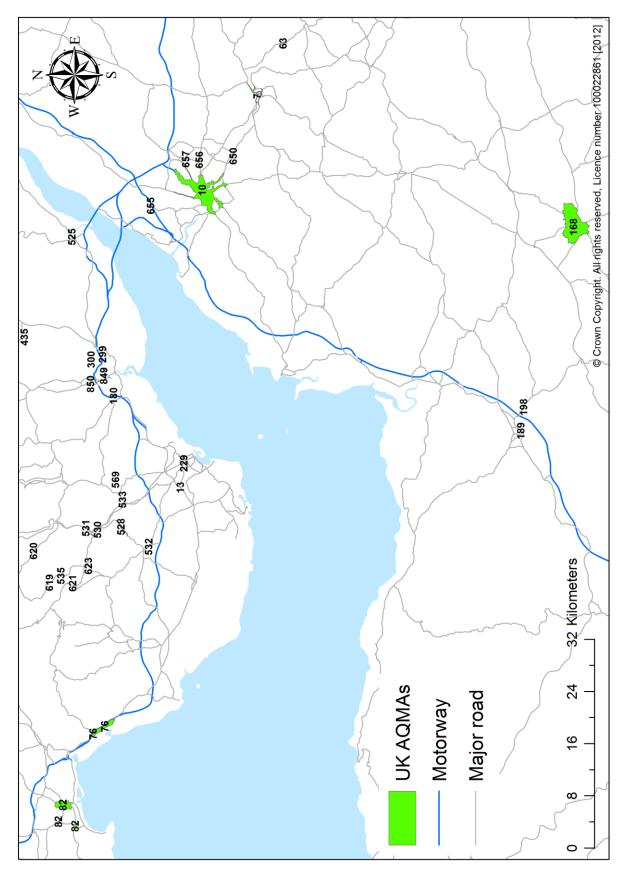


Figure 1.6 AQMAs of Glasgow, Edinburgh, Falkirk, Dundee, East Dunbartonshire, North Lanarkshire, South Lanarkshire, Perth and Kinross, Fife, Midlothian, West Lothian and Renfrewshire.

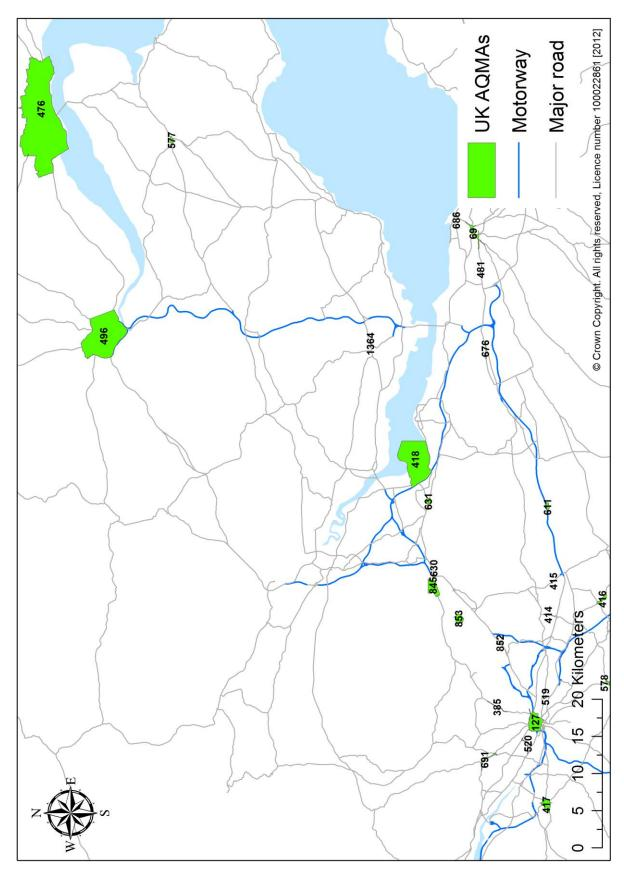


Figure 1.7 AQMAs of Antrim, Ballymena, Ballymoney, Newtonabbey, Castlereagh and Belfast.

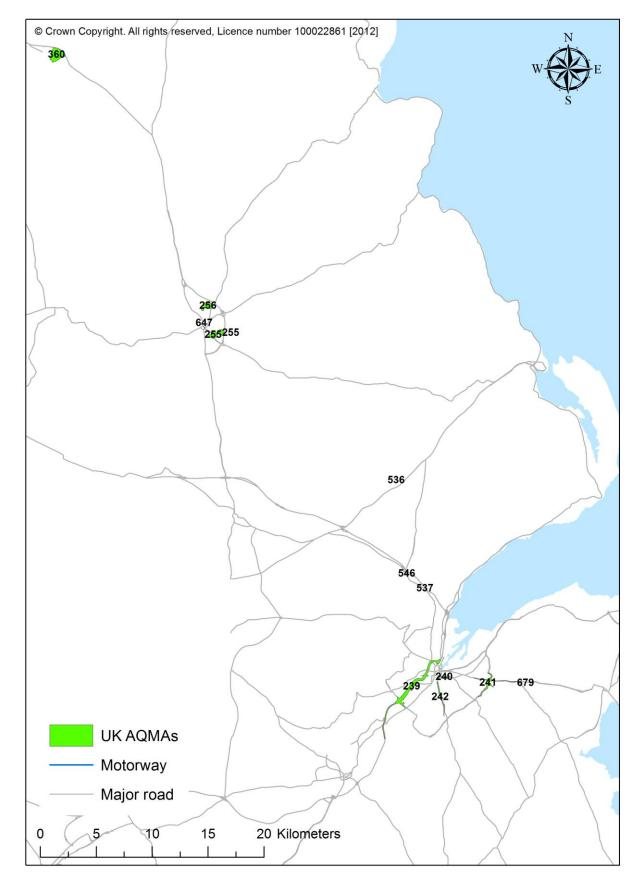


Figure 1.8 AQMAs of Leeds, Sheffield, Rotherham, Bolsover, Doncaster, Barnsley, Harrogate, York and Wakefield.

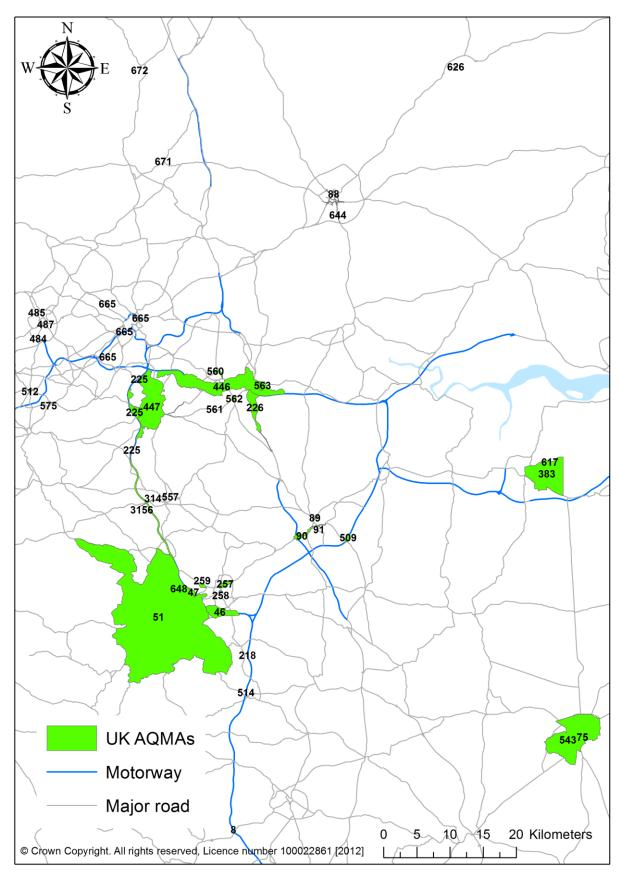
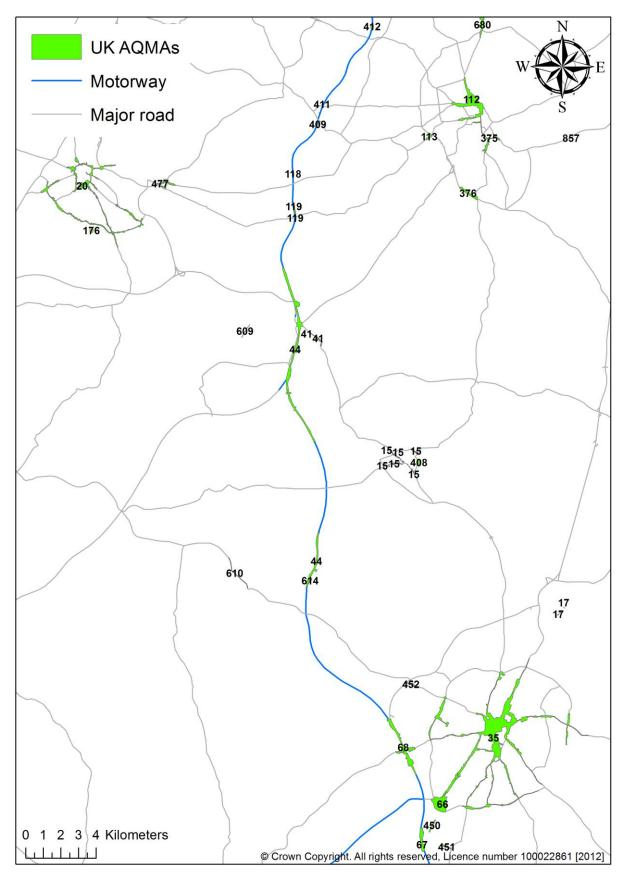


Figure 1.9 AQMAs of Leicester, Blaby, Broxtowe, Charnwood, North West Leicestershire, Derby, Erewash, Rushcliffe, Gedling and Nottingham.



Appendices

Appendix 1: 2011 UK AQMA attribute information Appendix 2: Methodology, AQMA metadata and maps

Appendix 1 – 2011 UK AQMA attribute information

Table A.1 provides attribute information for each UK AQMA in 2011 listed by AQMA_ID.

Table A.1 2011 UK AQMA attribute information.

| AQMA_ID | LOCAL_AUTH | TITLE |
|---------|---|------------------------------------|
| 1 | Aberdeen City Council | Aberdeen City Centre AQMA |
| 6 | Barnsley Metropolitan Borough Council | Barnsley AQMA No.1 |
| 7 | Bath & North East Somerset Council | Bath AQMA |
| 8 | Bolsover District Council | South Normanton AQMA |
| 9 | Boston Borough Council | Boston AQMA |
| 10 | Bristol City Council | Bristol AQMA |
| 11 | Broxbourne Borough Council | Broxbourne AQMA No. 1 |
| 13 | Cardiff County Council | Ely Bridge (formerly Cardiff West) |
| 15 | Charnwood Borough Council | Loughborough AQMA |
| 17 | Charnwood Borough Council | Syston AQMA |
| 18 | Colchester Borough Council | Colchester AQMA No.1 |
| 19 | Dartford Borough Council | Dartford AQMA No.1 |
| 20 | Derby City Council | Derby NO2 AQMA No.1: Ring Roads |
| 22 | Herefordshire Council | Hereford AQMA |
| 23 | Bexley, London Borough of | Bexley AQMA |
| 24 | Camden, London Borough of | Camden AQMA |
| 25 | Croydon, London Borough of | Croydon AQMA |
| 26 | Hackney, London Borough of | Hackney AQMA |
| 27 | Hammersmith & Fulham, London Borough of | Hammersmith and Fulham AQMA |
| 28 | Hillingdon, London Borough of | Hillingdon AQMA |
| 29 | Lambeth, London Borough of | Lambeth AQMA |
| 30 | Merton, London Borough of | Merton AQMA |
| 31 | Newham, London Borough of | Newham AQMA |
| 32 | Richmond, London Borough of | Richmond AQMA |
| 33 | Sutton, London Borough of | Sutton AQMA |
| 34 | Westminster, London Borough of | Westminster AQMA |
| 35 | Leicester City Council | Leicester AQMA |
| 38 | North Warwickshire Borough Council | Coleshill AQMA |
| 41 | North West Leicestershire District Council | Kegworth AQMA |
| 44 | North West Leicestershire District Council | M1 AQMA |
| 46 | Rotherham Metropolitan Borough Council | Rotherham AQMA 1 - Part1 (NO2) |
| 47 | Rotherham Metropolitan Borough Council | Rotherham AQMA 1 - Part 2 (NO2) |
| 48 | Runnymede Borough Council | Area 1 |
| 49 | Runnymede Borough Council | Area 2 |
| 51 | Sheffield City Council | Sheffield Citywide AQMA |
| 54 | Spelthorne Borough Council | Spelthorne AQMA |

| 56 | Three Divers District Council | Chorley Wood NO2 AQMA |
|----------|---|-----------------------------------|
| 56 57 | Three Rivers District Council | |
| | Three Rivers District Council | Chorleywood PM10 AQMA |
| 58 | Three Rivers District Council | Chandlers Cross NO2 AQMA |
| 59 | Three Rivers District Council | Chandlers Cross PM10 AQMA |
| 60 | Three Rivers District Council | Kings Langley NO2 AQMA |
| 61 | Tonbridge and Malling Borough Council | |
| 62 | Wiltshire Council | Westbury AQMA |
| 63 | Wiltshire Council | Bradford-on-Avon AQMA |
| 64 | Warrington Borough Council | Warrington AQMA No.1 |
| 65 | Wycombe District Council | Wycombe AQMA |
| 66 | Blaby District Council | AQMA 1 |
| 67 | Blaby District Council | AQMA 2 |
| 68 | Blaby District Council | AQMA 3 |
| 69 | Edinburgh City Council | Edinburgh AQMA No.1 (City Centre) |
| 70 | Gravesham Borough Council | Gravesham A2 AQMA |
| 71 | Gravesham Borough Council | Northfleet Industrial Area AQMA |
| 72 | Haringey, London Borough of | Haringey AQMA |
| 75 | Lincoln City Council | Lincoln AQMA |
| 76 | Neath & Port Talbot County Borough | Neath Port Talbot AQMA |
| | Council | Taibach/Margam |
| 82 | City and County of Swansea | Swansea AQMA |
| 86 | Thurrock Council | Thurrock AQMA |
| 88 | York City Council | York AQMA No.1 |
| 89 | Doncaster Metropolitan Borough Council | AQMA No.1 |
| 90 | Doncaster Metropolitan Borough Council | AQMA No.2 |
| 91 | Doncaster Metropolitan Borough Council | AQMA No.3 |
| 95 | Ealing, London Borough of | Ealing AQMA |
| 96 | Harrow, London Borough of | Harrow AQMA |
| 97 | Hounslow, London Borough of | Hounslow AQMA |
| 101 | Waltham Forest, London Borough of | Waltham Forest AQMA |
| 102 | Wandsworth, London Borough of | Wandsworth AQMA |
| 104 | Wiltshire Council | City Centre AQMA |
| 112 | Nottingham City Council | AQMA No.2 |
| 113 | Nottingham City Council | AQMA No.3 |
| 114 | Bromsgrove District Council | Lickley End AQMA |
| 117 | Corporation of the City of London | City of London AQMA |
| 118 | Erewash Borough Council | AQMA No.1 |
| 119 | Erewash Borough Council | AQMA No.2 |
| 120 | Brent, London Borough of | Brent AQMA |
| 120 | Lewisham, London Borough of | Lewisham AQMA |
| 122 | South Kesteven District Council | No.1 |
| 127 | Glasgow City Council | Glasgow City Centre AQMA |
| 127 | Wokingham District Council | Wokingham AQMA |
| 129 | Fenland District Council | Wisbech AQMA No.1 (SO2) |
| 130 | Fenland District Council | Wisbech AQMA No.2 (PM10) |
| | | |
| 132 | Southwark, London Borough of | Southwark AQMA |

| 133 | Surrey Health District Council | Surrey Heath AQMA |
|-----|--|---|
| 135 | Enfield, London Borough of | Enfield AQMA |
| 136 | Kensington & Chelsea, Royal Borough of | Kensington and Chelsea AQMA |
| 138 | Harborough District Council | Lutterworth AQMA |
| 139 | Barnet, London Borough of | Barnet AQMA |
| 140 | Greenwich, London Borough of | Greenwich AQMA |
| 141 | Tower Hamlets, London Borough of | Tower Hamlets AQMA |
| 144 | Sevenoaks District Council | AQMA No.1 (M20) |
| 145 | Sevenoaks District Council | AQMA No.2 (M25) |
| 146 | Sevenoaks District Council | AQMA No.3 (M26) |
| 147 | Sevenoaks District Council | AQMA No.4 (A20(T)) |
| 148 | Sevenoaks District Council | AQMA No. 5 (Riverhead) |
| 149 | Reigate and Banstead Borough Council | AQMA No.1 (M25) |
| 150 | Reigate and Banstead Borough Council | AQMA No.2 |
| 155 | Islington, London Borough of | Islington AQMA |
| 165 | Hertsmere Borough Council | Hertsmere AQMA No. 1 |
| 167 | Dover District Council | Dover Docks AQMA |
| 168 | South Somerset District Council | Yeovil AQMA |
| 169 | Sandwell Metropolitan Borough Council | Sandwell AQMA |
| 175 | Barking and Dagenham, London Borough of | Barking and Dagenham AQMA |
| 176 | Derby City Council | Derby PM10 AQMA |
| 177 | South Oxfordshire District Council | Henley AQMA |
| 179 | Northampton Borough Council | Northampton AQMA No.1 |
| 180 | Newport City Council | Glasllwch AQMA |
| 182 | Newport City Council | Shaftesbury/Crindau AQMA |
| 183 | Newport City Council | St Julians AQMA |
| 187 | Birmingham City Council | Birmingham AQMA |
| 188 | Kingston upon Thames, Royal Borough of | Kingston upon Thames AQMA |
| 189 | Taunton Deane Borough Council | East Reach AQMA |
| 191 | Shropshire Council | AQMA No.1 |
| 192 | Shropshire Council | AQMA No.2 |
| 193 | Shropshire Council | AQMA No.3 (amended) |
| 198 | Taunton Deane Borough Council | Henlade AQMA |
| 199 | Walsall Metropolitan Borough Council | Walsall AQMA |
| 204 | Hertsmere Borough Council | Hertsmere AQMA No. 2 |
| 205 | Hertsmere Borough Council | Hertsmere AQMA No. 3 |
| 206 | Hertsmere Borough Council | Hertsmere AQMA No. 4 |
| 207 | Norwich City Council | Norwich City Council AQMA No.1 (St Augustines) |
| 208 | Norwich City Council | Norwich City Council AQMA No.2 (Grapes Hill) |
| 209 | Norwich City Council | Norwich City Council AQMA No.3 (Castle AQMA) |
| 210 | Shropshire Council | Oswestry AQMA |
| 211 | Liverpool City Council | Liverpool City AQMA |
| 214 | Wyre Forest District Council | Welch Gate AQMA |

| 218 | Rotherham Metropolitan Borough Council | Rotherham AQMA 1 - Part 3 (NO2) |
|-----|---|---|
| 220 | Winchester City Council | Winchester Town Centre AQMA |
| 221 | King's Lynn and West Norfolk Borough Council | Railway Road AQMA |
| 222 | Luton Borough Council | Luton AQMA No.1 |
| 223 | Hastings Borough Council | Hastings Borough Council AQMA No.1 |
| 224 | Stoke-on-Trent City Council | Fenton (Burnham Street) AQMA |
| 225 | Wakefield Metropolitan District Council | M1 AQMA |
| 226 | Wakefield Metropolitan District Council | A1 AQMA |
| 227 | Redbridge, London Borough of | Redbridge AQMA |
| 228 | Reigate and Banstead Borough Council | AQMA No.3 (Horley) |
| 229 | Cardiff County Council | St Mary Street AQMA |
| 230 | Lancaster City Council | City of Lancaster AQMA |
| 231 | Broxbourne Borough Council | Broxbourne AQMA No. 2 |
| 232 | Broxbourne Borough Council | Broxbourne AQMA No. 3 |
| 238 | Newcastle City Council | AQMA No.1b (City Centre) |
| 239 | Belfast City Council | Belfast AQMA No.1 |
| 240 | Belfast City Council | Belfast AQMA No.2 |
| 241 | Belfast City Council | Belfast AQMA No.3 |
| 242 | Belfast City Council | Belfast AQMA No.4 |
| 243 | Strabane District Council | Strabane AQMA |
| 244 | Strabane District Council | Newtonstewart AQMA |
| 245 | Strabane District Council | Castlederg AQMA |
| 246 | Mid Devon District Council | Crediton AQMA |
| 247 | South Bucks District Council | South Bucks AQMA |
| 248 | Dover District Council | A20 AQMA |
| 251 | Scarborough Borough Council | Scarborough AQMA |
| 254 | Brighton and Hove Council | Brighton AQMA |
| 255 | Ballymena Borough Council | Ballykeel AQMA |
| 256 | Ballymena Borough Council | Dunclag AQMA |
| 257 | Rotherham Metropolitan Borough Council | Fitzwilliam Road (NO2) AQMA |
| 258 | Rotherham Metropolitan Borough Council | Wellgate (NO2) AQMA |
| 259 | Rotherham Metropolitan Borough Council | Wortley Road (NO2) AQMA |
| 262 | St Albans District Council | St Albans AQMA No. 1 |
| 264 | Wolverhampton City Council | Wolverhampton Air Quality Management Area 2005 |
| 265 | Eastleigh Borough Council | Eastleigh AQMA No.1 (A335) |
| 266 | Central Bedfordshire Council | South Bedfordshire AQMA |
| 267 | Rugby Borough Council | Rugby AQMA (NO2) |
| 268 | Brentwood Borough Council | Brentwood AQMA No.1 |
| 269 | Brentwood Borough Council | Brentwood AQMA No.2 |
| 270 | Brentwood Borough Council | Brentwood AQMA No.3 |
| 271 | Brentwood Borough Council | Brentwood AQMA No.4 |
| 272 | Brentwood Borough Council | Brentwood AQMA No.5 |
| 273 | Brentwood Borough Council | Brentwood AQMA No.6 |

| 274 | Brentwood Borough Council | Brentwood AQMA No.7 |
|-----|---|---|
| 275 | Boston Borough Council | Bargate Bridge AQMA |
| 276 | Windsor & Maidenhead, Royal Borough of | Y Y |
| 277 | Windsor & Maidenhead, Royal Borough | Windsor AQMA |
| 278 | Shropshire Council | Bridgnorth AQMA |
| 279 | West Oxfordshire District Council | Chipping Norton AQMA |
| 280 | West Oxfordshire District Council | Witney AQMA |
| 281 | Cheshire East Council | Congleton AQMA No.1 (Cranage) |
| 282 | Cheshire East Council | Congleton AQMA No.2 (West Road, Congleton) |
| 284 | Cheshire East Council | Congleton AQMA No.4 (The A34 and A54) |
| 285 | Wiltshire Council | Wilton Road AQMA |
| 290 | Exeter City Council | Exeter AQMA Order 2010 |
| 291 | Cheshire West and Chester Council | Whitby Rd/Station Rd AQMA |
| 292 | Tonbridge and Malling Borough Council | Tonbridge and Malling - Ditton AQMA |
| 293 | Tonbridge and Malling Borough Council | Tonbridge and Malling - Tonbridge High Street AQMA |
| 294 | Tonbridge and Malling Borough Council | Tonbridge and Malling - Wateringbury AQMA |
| 297 | Newport City Council | Malpas Road AQMA |
| 298 | Newport City Council | Caerleon Road AQMA |
| 299 | Newport City Council | Royal Oak Hill AQMA |
| 300 | Newport City Council | Caerleon High Street AQMA |
| 301 | St Albans District Council | St Albans AQMA No. 2 |
| 303 | Gravesham Borough Council | Gravesham A227 Wrotham Road/ B261 Old Road West AQMA |
| 304 | Gravesham Borough Council | Gravesham A226 One-way system AQMA |
| 305 | Gravesham Borough Council | Gravesham B262/B261 Pelham Arms Junction AQMA |
| 306 | Northumberland Council | Blyth Valley AQMA |
| 307 | Hertsmere Borough Council | Hertsmere AQMA No. 5 |
| 308 | Hertsmere Borough Council | Hertsmere AQMA No. 6 |
| 309 | New Forest District Council | Lyndhurst AQMA |
| 310 | New Forest District Council | Totton AQMA |
| 311 | Cambridge City Council | Cambridge AQMA |
| 312 | Torbay Borough Council | Hele Road AQMA |
| 313 | Luton Borough Council | Luton AQMA No.2 |
| 314 | Barnsley Metropolitan Borough Council | Barnsley AQMA No.2A |
| 315 | Barnsley Metropolitan Borough Council | Barnsley AQMA No.2B |
| 317 | Maidstone Borough Council | Maidstone Town AQMA |
| 318 | Warwick District Council | Leamington Spa AQMA |
| 319 | Warwick District Council | Warwick AQMA (Amended 2008) |
| 324 | Barnsley Metropolitan Borough Council | Barnsley AQMA No.3 |
| 325 | Kingston-upon-Hull City Council | Hull AQMA No.1(A) |

| 326 | Gateshead Metropolitan Borough Council | Gateshead AQMA No.1 (Town Centre) |
|-----|--|-----------------------------------|
| 327 | Elmbridge Borough Council | Esher AQMA |
| 328 | Elmbridge Borough Council | Walton Road, Molesey AQMA |
| 334 | Portsmouth City Council | Portsmouth AQMA No.6 |
| 335 | Portsmouth City Council | Portsmouth AQMA No.7 |
| 337 | Portsmouth City Council | Portsmouth AQMA No.9 |
| 339 | Portsmouth City Council | Portsmouth AQMA No.11 |
| 340 | Portsmouth City Council | Portsmouth AQMA No.12 |
| 342 | Aylesbury Vale District Council | Tring Road AQMA |
| 343 | Slough Borough Council | Slough AQMA No.1 |
| 344 | Slough Borough Council | Slough AQMA No.2: |
| 345 | Waverley Borough Council | Waverley AQMA No.1 - Farnham |
| 346 | Waverley Borough Council | Waverley AQMA No.2 - Godalming |
| 347 | Waverley Borough Council | Waverley AQMA No.3 - Hindhead |
| 348 | Blackpool Borough Council | Blackpool AQMA |
| 349 | St Albans District Council | St Albans AQMA No. 7 |
| 350 | Reigate and Banstead Borough Council | AQMA No.4 |
| 351 | Reigate and Banstead Borough Council | AQMA No.5 |
| 353 | Plymouth City Council | AQMA No.1 |
| 354 | Plymouth City Council | AQMA No.2 |
| 356 | South Hams District Council | A38 AQMA |
| 357 | Northampton Borough Council | Northampton AQMA No. 2 |
| 358 | Northampton Borough Council | Northampton AQMA No.3 |
| 360 | Ballymoney Borough Council | Ballymoney AQMA |
| 362 | Derry City Council | Derry AQMA |
| 363 | South Ribble Borough Council | AQMA No.1 |
| 364 | South Ribble Borough Council | AQMA No.2 |
| 365 | South Ribble Borough Council | AQMA No.3 |
| 366 | South Ribble Borough Council | AQMA No.4 |
| 368 | Southampton Council | AQMA No.1 (Bevois Valley) |
| 369 | Southampton Council | AQMA No.2 (Bitterne Road West) |
| 370 | Southampton Council | AQMA No.3 (Winchester Road) |
| 371 | Southampton Council | AQMA No.4 (Town Quay) |
| 372 | Southampton Council | AQMA No.5 (Redbridge Road) |
| 373 | Southampton Council | AQMA No.6 (Romsey Road) |
| 374 | Bolsover District Council | Barlborough AQMA No.1 |
| 375 | Rushcliffe Borough Council | AQMA No.1 |
| 376 | Rushcliffe Borough Council | AQMA No.2 |
| 378 | Gloucester City Council | Barton Street AQMA |
| 379 | Gloucester City Council | Priory Road AQMA |
| 381 | Preston Borough Council | AQMA No. 1 |
| 382 | Preston Borough Council | AQMA No.2 |
| 383 | North Lincolnshire Council | Scunthorpe AQMA |
| 384 | Calderdale Metropolitan Borough Council | Calderdale AQMA No.1 |
| 385 | East Dunbartonshire Council | Kirkintilloch Road AQMA |
| 386 | South Northamptonshire Council | Towcester AQMA |

| 387 | Blackburn with Darwen Borough Council | AQMA 1 - Intack |
|-----|--|--|
| 388 | Blackburn with Darwen Borough Council | AQMA 2 - Bastwell |
| 389 | Blackburn with Darwen Borough Council | AQMA 3 - A666 between Robert Street and Wraith Street |
| 390 | Blackburn with Darwen Borough Council | AQMA 4 - Witton |
| 391 | Blackburn with Darwen Borough Council | AQMA 5 - Earcroft |
| 394 | Newcastle City Council | AQMA No.5 (Gosforth) |
| 395 | Teignbridge District Council | Teignmouth AQMA |
| 396 | Teignbridge District Council | Newton Abbot AQMA |
| 397 | Teignbridge District Council | Dawlish AQMA |
| 398 | Teignbridge District Council | Kingskerswell AQMA |
| 399 | Tunbridge Wells Borough Council | A26 AQMA |
| 400 | Huntingdonshire District Council | Huntingdon AQMA |
| 401 | Huntingdonshire District Council | St Neots AQMA |
| 402 | Adur District Council | Shoreham AQMA |
| 403 | Adur District Council | Southwick AQMA |
| 404 | Lewes District Council | Lewes Town Centre AQMA |
| 405 | Carlisle City Council | A7 AQMA |
| 406 | New Forest District Council | Fawley AQMA |
| 407 | Chelmsford Borough Council | Chelmsford AQMA |
| 408 | Charnwood Borough Council | Great Central Railway AQMA |
| 409 | Broxtowe Borough Council | Broxtowe AQMA No.1 |
| 410 | Broxtowe Borough Council | Broxtowe AQMA No.2 |
| 411 | Broxtowe Borough Council | Broxtowe AQMA No.3 |
| 412 | Broxtowe Borough Council | Broxtowe AQMA No.4 |
| 413 | Cornwall Council | Kerrier AQMA |
| 414 | North Lanarkshire Council | Coatbridge AQMA |
| 415 | North Lanarkshire Council | Chapelhall AQMA |
| 416 | North Lanarkshire Council | Motherwell AQMA |
| 417 | Renfrewshire Council | Paisley AQMA (amended) |
| 418 | Falkirk Council | Grangemouth AQMA |
| 419 | Warrington Borough Council | Warrington AQMA No.2 |
| 420 | Watford Borough Council | AQMA No.1 (St Albans Rd) |
| 421 | Watford Borough Council | AQMA No.2 (Vicarage Rd) |
| 422 | Watford Borough Council | AQMA No.3 (Aldenham Road) |
| 423 | Watford Borough Council | AQMA No.4 (Chalk Hill) |
| 424 | Watford Borough Council | AQMA No.5 (A405/Horseshoe Lane) |
| 425 | Watford Borough Council | AQMA No.6 (M1/Meriden) |
| 431 | South Staffordshire District Council | AQMA No.1 (Woodbank) |
| 432 | South Staffordshire District Council | AQMA No.2 (Bursnips) |
| 432 | South Staffordshire District Council | AQMA No.4 (Wedges Mills) |
| 435 | Monmouthshire Council | Usk AQMA |
| 436 | Limavady Borough Council | Dungiven AQMA |
| 430 | Herefordshire Council | Bargates (Leominster) AQMA |
| 437 | | Fareham AQMA |
| 430 | Fareham Borough Council | |

| 439 | Pourpomouth Porough Coupoil | Bournemouth AQMA No.1 |
|-----|--|---|
| 439 | Bournemouth Borough Council South Oxfordshire District Council | Wallingford AQMA |
| 440 | | Ipswich AQMA No.1 |
| 441 | Ipswich Borough Council Ipswich Borough Council | Ipswich AQMA No.2 |
| 442 | Ipswich Borough Council | Ipswich AQMA No.3 |
| 443 | · · · · · · · · · · · · · · · · · · · | |
| 445 | Canterbury City Council Thanet District Council | Canterbury AQMA No.1 |
| | | Birchington AQMA |
| 446 | Wakefield Metropolitan District Council | M62 AQMA |
| 447 | Wakefield Metropolitan District Council | Wakefield City AQMA |
| 448 | Reigate and Banstead Borough Council | |
| 449 | Reigate and Banstead Borough Council | AQMA No.9 |
| 450 | Blaby District Council | AQMA 4A |
| 451 | Blaby District Council | AQMA 4B |
| 452 | Blaby District Council | AQMA 5 |
| 453 | Eastleigh Borough Council | Eastleigh AQMA No.2 (M3) |
| 454 | Eastleigh Borough Council | Eastleigh AQMA No.3 |
| 455 | Calderdale Metropolitan Borough Council | Calderdale AQMA No.2 |
| 456 | Fenland District Council | Wisbech AQMA No.3 (NO2) |
| 457 | Huntingdonshire District Council | Brampton AQMA |
| 458 | Huntingdonshire District Council | Hemingford to Fenstanton (A14) AQMA |
| 459 | Sevenoaks District Council | AQMA No. 8 (Swanley Town Centre) |
| 460 | Sevenoaks District Council | AQMA No.9 (Seal High Street) |
| 461 | Sevenoaks District Council | AQMA No.10 (Sevenoaks High Street) |
| 462 | Sevenoaks District Council | AQMA No.11 (Westerham Town Centre) |
| 463 | Sevenoaks District Council | AQMA No.12 (Sevenoaks Bat & Ball) |
| 464 | Havering, London Borough of | Havering AQMA |
| 465 | Fenland District Council | Whittlesey AQMA No.1 (SO2) |
| 466 | Suffolk Coastal District Council | Woodbridge AQMA |
| 467 | Reading Borough Council | Reading AQMA |
| 473 | Dartford Borough Council | Dartford AQMA No.2 |
| 474 | Dartford Borough Council | Dartford AQMA No.3 |
| 475 | Dartford Borough Council | Dartford AQMA No.4 |
| 476 | Dundee City Council | Dundee AQMA |
| 477 | Derby City Council | Derby NO2 AQMA No.2: A52 |
| 478 | Calderdale Metropolitan Borough Council | Calderdale AQMA No.3 (Hebden Bridge) |
| 479 | North East Lincolnshire Council | Immingham AQMA |
| 480 | Colchester Borough Council | Colchester AQMA No.2 |
| 481 | Edinburgh City Council | Edinburgh AQMA No.2 (St John's Road) |
| 482 | South Tyneside Metropolitan Borough Council | AQMA No.1 |
| 483 | South Tyneside Metropolitan Borough Council | AQMA No.2 |
| 484 | Bradford City Council | AQMA No.1 |
| 485 | Bradford City Council | AQMA No.2 |

| 486 | Bradford City Council | AQMA No.3 |
|------------|--|--|
| 487 | Bradford City Council | AQMA No.4 |
| 489 | Reigate and Banstead Borough Council | |
| 490 | Cheshire East Council | Nantwich AQMA |
| 491 | Mid Devon District Council | Cullompton AQMA |
| 492 | Sevenoaks District Council | AQMA No.6 (M25-PM10) |
| 493 | Bromley Council, London Borough of | Bromley AQMA |
| 494 | Carlisle City Council | AQMA No.2 |
| 494 | West Dorset District Council | Chideock AQMA |
| 495 | Perth & Kinross Council | Perth AQMA |
| 490 | Uttlesford District Council | Uttlesford AQMA No.1 |
| 497 | Uttlesford District Council | Uttlesford AQMA No.2 |
| 498 | Uttlesford District Council | Uttlesford AQMA No.3 |
| 499 500 | Peterborough Council | AQMA No.1 |
| 500 | | |
| 502 | East Staffordshire Borough Council East Staffordshire Borough Council | Burton-Upon-Trent AQMA No.1 Burton-Upon-Trent AQMA No.2 |
| | | A14 Corridor AQMA |
| 503 | South Cambridgeshire District Council | |
| 504 | Chichester District Council | Chichester (St Pancras) AQMA |
| 505 | Chichester District Council | Chichester (Orchard St) AQMA |
| 506 | Chichester District Council | Chichester (Stockbridge Roundabout) |
| 507 | Wychavon District Council | Port Street (Evesham) AQMA |
| 508 | Epsom & Ewell Borough Council | Ewell AQMA |
| 509 | Doncaster Metropolitan Borough Council | AQMA No.4 |
| 510 | Calderdale Metropolitan Borough Council | Calderdale AQMA No.4 (Luddendenfoot) |
| 511 | Calderdale Metropolitan Borough Council | Calderdale AQMA No.5 (Stump Cross) |
| 512 | Calderdale Metropolitan Borough Council | Calderdale AQMA No.6 (Brighouse) |
| 513 | Chiltern District Council | Chesham AQMA |
| 514 | Bolsover District Council | Barlborough AQMA No.2 |
| 515 | Nuneaton and Bedworth Borough Council | Leicester Road Gyratory AQMA |
| 516 | East Hertfordshire District Council | Bishops Stortford AQMA |
| 517 | Vale of White Horse District Council | Abingdon AQMA |
| 519 | Glasgow City Council | Parkhead Cross AQMA |
| 520 | Glasgow City Council | Byres Rd/Dumbarton Rd AQMA |
| 521 | Dover District Council | High Street/Ladywell AQMA |
| 522 | Wiltshire Council | London Road AQMA |
| 523 | Fareham Borough Council | Portland Street AQMA |
| 524 | Dudley Metropolitan Borough Council | Dudley AQMA |
| 525 | Monmouthshire Council | Chepstow AQMA |
| 527 | Torbay Borough Council | Brixham AQMA |
| 528 | Rhondda-Cynon-Taff Council | Tonteg-Church Village-Llantwit Fardre (A473) AQMA |
| 529 | Rhondda-Cynon-Taff Council | Aberdare Town Centre AQMA |
| 530 | Rhondda-Cynon-Taff Council | Broadway AQMA |

| 531 | Rhondda-Cynon-Taff Council | Cilfynydd AQMA |
|-----|---|---|
| 532 | Rhondda-Cynon-Taff Council | Mwyndy AQMA |
| 533 | Rhondda-Cynon-Taff Council | Nantgarw AQMA |
| 534 | Rhondda-Cynon-Taff Council | Pontypridd Town Centre AQMA |
| 535 | Rhondda-Cynon-Taff Council | Tylorstown AQMA |
| 536 | Newtownabbey Borough Council | AQMA No.2 (Ballyclare) |
| 537 | Newtownabbey Borough Council | AQMA No.3 (Elmfield) |
| 538 | Lancaster City Council | Carnforth AQMA |
| 539 | Burnley Borough Council | Duke Bar AQMA |
| 540 | Dungannon District Council | Church Street AQMA |
| 541 | Powys County Council | New Road (Newtown) AQMA |
| 542 | Cannock Chase District Council | Cannock Chase AQMA |
| 543 | Lincoln City Council | Lincoln PM10 AQMA |
| 544 | Northampton Borough Council | Northampton AQMA No.4 |
| 545 | Midlothian Council | Pathhead AQMA |
| 546 | Newtownabbey Borough Council | AQMA No.4 (Sandyknowes) |
| 547 | Cheshire East Council | Congleton AQMA No.5 (Lower Heath) |
| 548 | Cheshire East Council | Congleton AQMA No.6 (Sandbach) |
| 549 | Walsall Metropolitan Borough Council | Chuckery AQMA (PM10) |
| 550 | Cheshire East Council | Chester Road AQMA |
| 551 | Vale of White Horse District Council | Botley AQMA |
| 552 | Aylesbury Vale District Council | Friarage Road AQMA |
| 553 | Aylesbury Vale District Council | Stoke Road AQMA |
| 554 | Southampton Council | AQMA No.7 (Millbrook Road West) |
| 555 | Southampton Council | AQMA No.8 (Commercial Road) |
| 556 | Gateshead Metropolitan Borough Council | Gateshead AQMA No.2 (Birtley) |
| 557 | Barnsley Metropolitan Borough Council | Barnsley AQMA No.4 |
| 558 | Barnsley Metropolitan Borough Council | Barnsley AQMA No.5 |
| 559 | Cotswold District Council | Birdlip AQMA |
| 560 | Wakefield Metropolitan District Council | Castleford AQMA |
| 561 | Wakefield Metropolitan District Council | Featherstone AQMA |
| 562 | Wakefield Metropolitan District Council | Pontefract AQMA |
| 563 | Wakefield Metropolitan District Council | Knottingley AQMA |
| 564 | Carlisle City Council | AQMA No.3 |
| 565 | Carlisle City Council | AQMA No.4 |
| 566 | Carlisle City Council | AQMA No.5 |
| 567 | Carlisle City Council | AQMA No.6 |
| 568 | Lichfield City Council | A5 Muckley Corner AQMA (no.1) |
| 569 | Caerphilly County Borough Council | Caerphilly Town Centre AQMA |
| 571 | Tonbridge and Malling Borough Council | Tonbridge and Malling - Aylesford AQMA |
| 572 | Tonbridge and Malling Borough Council | Tonbridge and Malling - Larkfield AQMA |
| 573 | Warwick District Council | Warwick Road (Kenilworth) AQMA |
| 574 | Warwick District Council | New Street (Kenilworth) AQMA |
| 575 | Kirklees Metropolitan Council | Kirklees AQMA |
| 576 | Cheshire East Council | Nantwich Road AQMA (Crewe) |
| | | |

| 577 | Fife Council | Bonnygate AQMA |
|-----|---|--------------------------------|
| 578 | South Lanarkshire Council | Whirlies Roundabout AQMA |
| 579 | Reigate and Banstead Borough Council | |
| 580 | Armagh City Council | |
| 580 | Milton Keynes Borough Council | Armagh AQMA Olney AQMA |
| | , , , | |
| 582 | Forest Heath District Council | Newmarket AQMA |
| 583 | South Oxfordshire District Council | Watlington AQMA |
| 584 | Swale Borough Council | Newington AQMA |
| 585 | Cornwall Council | Bodmin AQMA |
| 587 | Tewkesbury Borough Council | Tewkesbury Town Centre AQMA |
| 588 | West Berkshire Council | Newbury AQMA |
| 589 | St Helens Metropolitan Borough Council | M6 AQMA (No.1) |
| 590 | St Helens Metropolitan Borough Council | Newton High Street AQMA (No.2) |
| 591 | Suffolk Coastal District Council | Dooley Inn AQMA |
| 592 | Northampton Borough Council | Northampton AQMA No.5 |
| 593 | Northampton Borough Council | Northampton AQMA No.6 |
| 594 | Northampton Borough Council | Northampton AQMA No.7 |
| 595 | Northampton Borough Council | Northampton AQMA No.8 |
| 596 | Northampton Borough Council | Northampton AQMA No.9 |
| 597 | Northampton Borough Council | Northampton AQMA No.10 |
| 598 | Northampton Borough Council | Northampton AQMA No.11 |
| 599 | Worcester City Council | Bridge Street/Dolday AQMA |
| 600 | Worcester City Council | Lowesmoor/Rainbow Hill AQMA |
| 601 | Worcester City Council | Newtown Road AQMA |
| 602 | Sefton Metropolitan Borough Council | AQMA 1 |
| 603 | Sefton Metropolitan Borough Council | AQMA 2 |
| 604 | Sefton Metropolitan Borough Council | AQMA 3 |
| 605 | Stratford on Avon District Council | Studley AQMA |
| 606 | Wyre Forest District Council | Kidderminster (Ring Road) AQMA |
| 607 | South Hams District Council | Ivybridge AQMA |
| 608 | South Hams District Council | Totnes AQMA |
| 609 | North West Leicestershire District Council | Castle Donnington AQMA |
| 610 | North West Leicestershire District Council | Coalville AQMA |
| 611 | North Lanarkshire Council | Harthill AQMA |
| 612 | Wyre Borough Council | Chapel Street AQMA |
| 613 | Windsor & Maidenhead, Royal Borough of | Bray/M4 AQMA |
| 614 | North West Leicestershire District | Copt Oak AQMA |
| 617 | North Lincolnshire Council | Low Santon AQMA |
| 618 | Bedford Borough Council | Bedford Town Centre AQMA |
| 619 | Rhondda-Cynon-Taff Council | Ferndale AQMA |
| 620 | Rhondda-Cynon-Taff Council | Mountain Ash Town Centre AQMA |
| 621 | Rhondda-Cynon-Taff Council | Llwynypia AQMA |
| 622 | Rhondda-Cynon-Taff Council | Nightingales Bush AQMA |

| 623 | Rhondda-Cynon-Taff Council | Cymmer AQMA |
|-----|---|---|
| 623 | Lancaster City Council | Galgate AQMA |
| 625 | Coventry City Council | Coventry City-Wide AQMA |
| 626 | Ryedale District Council | Malton AQMA |
| 627 | | Painswick Road AQMA |
| | Gloucester City Council | |
| 628 | West Lancashire District Council | Ormskirk AQMA |
| 629 | Derbyshire Dales District Council | Cubeley AQMA |
| 630 | Falkirk Council | Banknock & Haggs AQMA |
| 631 | Falkirk Council | Falkirk AQMA (Annual Mean) |
| 632 | Falkirk Council | Falkirk AQMA (Hourly Mean) |
| 633 | Gravesham Borough Council | Gravesham Parrock Street AQMA |
| 634 | Gravesham Borough Council | Gravesham Echo Junction AQMA |
| 635 | Babergh District Council | Sudbury AQMA |
| 636 | Elmbridge Borough Council | Weybridge AQMA |
| 637 | Elmbridge Borough Council | Hampton Court AQMA |
| 638 | Elmbridge Borough Council | Cobham AQMA |
| 639 | Elmbridge Borough Council | Hinchley Wood AQMA |
| 640 | Elmbridge Borough Council | Walton AQMA |
| 641 | Cheshire East Council | Disley AQMA |
| 642 | Cheshire East Council | Knutsford AQMA |
| 643 | Cheshire East Council | Macclesfield AQMA |
| 644 | York City Council | York AQMA No.2 |
| 645 | Bromsgrove District Council | Stoke Heath AQMA |
| 646 | Bromsgrove District Council | Hagley AQMA |
| 647 | Ballymena Borough Council | Linenhall Street (Ballymena AQMA No.3) |
| 648 | Rotherham Metropolitan Borough Council | Rotherham AQMA No.1 (Part 4) |
| 649 | Worthing Borough Council | Worthing AQMA |
| 650 | Bath & North East Somerset Council | Keynsham AQMA |
| 651 | East Hampshire District Council | Bordon AQMA |
| 652 | Rochford District Council | Rochford AQMA |
| 653 | North East Lincolnshire Council | Grimsby AQMA |
| 654 | Forest of Dean District Council | Lydney AQMA |
| 655 | South Gloucestershire District Council | Cribbs Causeway AQMA |
| 656 | South Gloucestershire District Council | Kingswood AQMA |
| 657 | South Gloucestershire District Council | Staple Hill AQMA |
| 659 | Medway Council | Central Medway AQMA |
| 660 | Medway Council | Rainham AQMA |
| 661 | Medway Council | Gillingham AQMA |
| 662 | Newry and Mourne District Council | Newry (Urban Centre) AQMA |
| 663 | East Hertfordshire District Council | Hertford AQMA |
| 664 | Poole Borough Council | Poole AQMA |
| 665 | Leeds City Council | Leeds AQMAs |
| 666 | Oxford City Council | The City of Oxford |
| 667 | Thanet District Council | Thanet AQMA High St, St Lawrence |
| 668 | St Edmundsbury Borough Council | St Edmundsbury Borough AQMA |
| | | 2010/1 |

| 669 | Stratford on Avon District Council | Stratford upon Avon District Council (No 1) 2010 |
|-----|--------------------------------------|--|
| 671 | Harrogate Borough Council | Knaresborough AQMA No1 |
| 672 | Harrogate Borough Council | Ripon AQMA No1 |
| 673 | South Lakeland District Council | Variation to existing Kendal AQMA |
| 674 | Horsham District Council | Horsham AQMA No1 |
| 675 | Ribble Valley Borough Council | Whalley Road, Clitheroe (No 1) |
| 676 | West Lothian Council | Broxburn AQMA |
| 677 | Bracknell Forest Borough Council | Area 2: The Bracknell Road (B3348) and Crowthorne High Street, Crowthorne AQMA |
| 678 | Bracknell Forest Borough Council | Area 1: The Bagshot Road (A322) Horse and Groom Roundabout Downshire Way AQMA |
| 679 | Castlereagh Borough Council | Normandy Court, Dundonald |
| 680 | Gedling Borough Council | Gedling no 2 AQMA |
| 681 | Ipswich Borough Council | Ipswich AQMA No. 4 |
| 684 | Aberdeen City Council | Anderson Drive AQMA |
| 685 | Aberdeen City Council | Wellington Road AQMA |
| 686 | Edinburgh City Council | Great Junction Street AQMA |
| 687 | Swale Borough Council | AQMA2 - Ospringe St, Faversham, Kent |
| 688 | Durham County Council | Air Quality Management Area (Durham City)(No1) |
| 689 | Pendle Borough Council | Air Quality Management Area (Colne) |
| 690 | Wiltshire Council | Marlborough Air Quality Management Area |
| 691 | East Dunbartonshire Council | East Dunbartonshire Council AQMA |
| 692 | Reigate and Banstead Borough Council | AQMA No 11 |
| 693 | Reigate and Banstead Borough Council | AQMA No 12 |
| 844 | Cheshire West and Chester Council | AQMA Boughton No2 |
| 845 | Falkirk Council | Falkirk Council AQMA no 5 Order 2011 |
| 846 | Cardiff County Council | Stephenson Court AQMA |
| 847 | Epping Forest District Council | AQMA (Epping Forest District Council) no 2 |
| 849 | Newport City Council | Newport City Council Chepstow Road Air Quality Management Order 2011 |
| 850 | Newport City Council | Newport City Council Malpas Road AQMA 2011 |
| 851 | North Devon District Council | North Devon Council AQMA no1 |
| 852 | North Lanarkshire Council | North Lanarkshire AQMA (Moodiesburn) 2011 |
| 853 | North Lanarkshire Council | North Lanarkshire AQMA (Croy) 2011 |
| 854 | South Kesteven District Council | Brooke St and Manthorpe Rd AQMA |
| 855 | Stoke-on-Trent City Council | Stoke on Trent Air quality Management Order 2011 |
| 856 | Warrington Borough Council | Warrington Borough Council AQMA Order no 3 2010 |
| 857 | Rushcliffe Borough Council | Rushcliffe Borough Council AQMA no 1 Order 2011 |

| Greater Manchester | Greater Manchester AQMA |
|--|---|
| Poole Borough Council | Area No 2 Ashley Road |
| Cheshire East Council | Earl Street Crewe |
| East Devon District Council | East Devon AQMA |
| Fife Council | Appin Crescent Dunfermline |
| Halton Borough Council | Halton Widnes No 1 |
| Halton Borough Council | Halton AQMA No 2 |
| Horsham District Council | Horsham Cowfold AQMA |
| West Dorset District Council | Dorchester AQMA |
| Bromsgrove District Council | AQMA No 4 Worcester Road |
| West Berkshire Council | West Berkshire Thatcham AQMA |
| Cheshire East Council | Wistaston Road Crewe AQMA |
| Carmarthenshire County Council | Carmarthenshire Llandeilo AQMA |
| Cheltenham Borough Council | Cheltenham Whole Borough AQMA |
| Derry City Council | Dales Corner AQMA |
| Derry City Council | Buncrana Rd/Racecourse Rd AQMA |
| St Helens Metropolitan Borough Council | AQMA No.3 (Borough Rd) |
| St Helens Metropolitan Borough Council | AQMA No.4 (Reflection Court) |
| Wiltshire Council | Devizes (Shanes Castle) AQMA |
| King's Lynn and West Norfolk Borough Council | Gaywood Clock AQMA |
| Norwich City Council | AQMA No.4 Riverside Road |
| South Staffordshire District Council | AQMA No 5 Oak Farm |
| | Poole Borough CouncilCheshire East CouncilEast Devon District CouncilFife CouncilHalton Borough CouncilHalton Borough CouncilHorsham District CouncilWest Dorset District CouncilBromsgrove District CouncilWest Berkshire CouncilCheshire East CouncilCarmarthenshire County CouncilDerry City CouncilDerry City CouncilSt Helens Metropolitan BoroughCouncilSt Helens Metropolitan BoroughCouncilWiltshire CouncilKing's Lynn and West Norfolk BoroughCouncilNorwich City Council |

*The modelling carried out to determine the extent of the AQMAs in the Greater Manchester area was coordinated for all of the local authorities (Bolton, Bury, Manchester, Oldham, Rochdale, Salford, Stockport, Tameside, Trafford and Wigan). This resulted in the creation of one aggregated AQMA polygon (AQMA_ID 999) encompassing all of the AQMAs in the Greater Manchester area.

Appendix 2 – Methodology, AQMA metadata and maps

Overview

Data describing the extent and location of the new and amended AQMAs in the UK in 2011 were received in a variety of formats:

- ESRI shapefiles
- MapInfo TAB and MID/MIF files
- Adobe PDF or graphics files (e.g., JPEGs, TIFs etc).

Data in each format required processing using a different method as described below.

Shapefiles

All shapefiles were imported into ArcMap for processing. Some shapefiles were provided as polygons: these required no further processing. Some Local Authorities provided shapefiles containing polylines which were converted into polygons in ArcMap.

MapInfo TAB and MID/MIF files

MapInfo format files were initially converted into ESRI shapefiles using the Universal Translator tool in MapInfo. Following this the shapefiles were imported into ArcMap and processed as described in the shapefile methodology.

Graphics or image Files

The boundaries of the AQMAs supplied as Adobe PDF or graphics files (e.g., JPEGs, TIFs etc) were digitised in ArcMap using shapefiles that have been prepared internally for the UK AAQA contract. The shapefiles were used as a backdrop for this digitising. These shapefiles consist of UK major roads, B roads, and minor roads across the UK in the correct coordinates.

Creation of the updated shapefile

Once shapefiles had been supplied or created for all the newly declared and amended AQMAs, metadata (or attributes) were assigned to each shapefile as described in Table A.2. This information was taken from the Bureau Veritas-Transport & Travel Research Ltd. AQMA archive database. Where supplementary information was required, this was obtained directly from the declaring Local Authority.

The processed shapefiles for each AQMA were assigned unique IDs (AQMA_ID). These AQMA_IDs are consistent with the AQMA_IDs used in the database of AQMAs held on the Air Quality Archive (<u>http://aqma.defra.gov.uk/maps.php</u>). The AQMA_IDs are listed in Appendix 2.

Revoked or amended AQMAs were removed from a copy of the previous year's AQMA dataset.

All the AQMAs were then merged together with the updated previous year AQMA dataset to form the updated UK AQMA dataset.

AQMA metadata and maps

The most recent dataset is available from Defra's GIS unit by contacting Carol Hrynkiewicz (<u>Carol.Hrynkiewicz@defra.gsi.gov.uk</u>). The GIS datasets can be opened and viewed using specialised GIS software. The dataset is also available in Published Map document Format (PMF). The PMF form of the GIS dataset can also be opened and viewed in ArcReader

(<u>http://www.esri.com/software/arcgis/arcreader/index.html</u>), a free, easy-to-use desktop mapping application that allows users to view, explore, and print maps.

The AQMA GIS dataset is composed of several file types and includes a Microsoft Database table (dBASE or .dbf file). The Database table can be opened and read in Microsoft Excel. The Database table contains complete attribute information for each UK AQMA. A list of attributes contained within the GIS database and the associated Database table are shown in Table A.2.

| Field name | Description |
|------------|--|
| LA_ID | Unique ID for each local authority |
| AQMA_ID | Unique ID for each AQMA |
| LOCAL_AUTH | Local Authority name |
| TITLE | AQMA name |
| DESCRIPTIO | Written description of the extent of the AQMA boundary |
| PROCESSING | Initial format of the AQMA data obtained from the Local Authority and indication of the processing method utilised |
| NEW_REVISE | 1 to indicate that this AQMA is new or revised for the current dataset |
| NO2 | 1 to indicate that the AQMA was declared for NO ₂ |
| PM10 | 1 to indicate that the AQMA was declared for PM ₁₀ |
| SO2 | 1 to indicate that the AQMA was declared for SO ₂ |
| BENZENE | 1 to indicate that the AQMA was declared for Benzene |
| AREA_M2 | The area of each AQMA (m ²) |
| AREA_KM2 | The area of each AQMA (km ²) |

 Table A.2 Descriptions of the field names used in the AQMA GIS dataset.



The Gemini Building Fermi Avenue Harwell Didcot Oxfordshire OX11 0QR

Tel: 0870 190 1900 Fax: 0870 190 6318

www.aeat.co.uk