

# GIS Dataset of Air Quality Management Areas

2011 Update







## Report for Defra and the Devolved Administrations

Unrestricted AEAT/ENV/R/3161 ED46644 Issue Number 1 Date 25/05/2011







**Customer:** 

The Department for Environment, Food and Rural Affairs, Welsh Assembly Government, the Scottish Government and the Department of the Environment for Northern Ireland

**Customer reference:** 

AQ0634

Confidentiality, copyright & reproduction:

© Copyright Defra

This report is the Copyright of Defra and has been prepared by AEA Technology plc under contract to Defra dated 06/07/2010. The contents of this report may not be reproduced in whole or in part, nor passed to any organisation or person without the specific prior written permission of Defra. AEA Technology plc accepts no liability whatsoever to any third party for any loss or damage arising from any interpretation or use of the information contained in this report, or reliance on any views expressed therein.

**AEA** reference:

ID: AEAT/ENV/R/3161

Ref: ED46644- Issue Number 1

Contact:

Sally Cooke

AEA Technology plc

Gemini Building, Harwell, Didcot, OX11 0QR

t: 0870 190 2548

f: 0870 190 4850

e: Sally.Cooke@aeat.co.uk

AEA is a business name of AEA Technology plc AEA is certificated to ISO9001 and ISO14001

**Author:** 

Justin Lingard and Sally Cooke

Soh Stednos.

**Approved By:** 

John Stedman

Date:

25 May 2011

Signed:

W:\aqma\_mapping\2011update\report\ 2011 Updated GIS Dataset of Air Quality Management Areas final.docx

## **Executive summary**

This report presents and describes the compilation of the 2011 updated Geographical Information Systems (GIS) dataset of Air Quality Management Area (AQMA) boundaries in the UK. This new dataset includes information on changes to AQMA boundaries up to December 2010.

This dataset is compiled annually and updated on behalf of Defra by AEA under the UK Ambient Air Quality Assessments Contract (AAQA, AQ0634).

The information contained within the Bureau Veritas-Transport & Travel Research Ltd. AQMA archive database (previously maintained by the University of Western England) was used to derive a list of Local Authorities who had declared, amended or revoked AQMAs since the 2010 update (Lingard and Cooke, 2010). 41 Local Authorities declared new AQMAs or made amendments to existing AQMAs in 2010 and 6 Local Authorities revoked some or all of their AQMAs. These Local Authorities were contacted to request a GIS dataset describing the location and boundary of their AQMA(s). Different methods were then used to process the data received from local authorities. Maps showing the locations of the AQMAs in the UK in 2010 are presented in the report.

The Appendices to this report contain the details of the methodology used to compile the dataset in 2011 and attribute information (AQMA\_ID, Local Authority name and AQMA title) for each UK AQMA in 2010. Compilation of an updated dataset is recommended next year.

## **Table of contents**

1	2011	Update	4
		Overview	
		Dataset copyright	
		Data gaps and future updates	
		Maps	

### **Appendices**

Appendix 1 2010 U	K AQMA	attribute	information
-------------------	--------	-----------	-------------

Appendix 2 Methodology, AQMA metadata and maps

## 1 2011 Update

#### 1.1 Overview

This report presents and describes the compilation of the 2011 updated GIS dataset of Air Quality Management Area (AQMA) boundaries in the UK. This dataset is compiled annually and updated on behalf of Defra by AEA as part of the UK Ambient Air Quality Assessments Contract (AAQA, AQ0634). This new dataset includes information on changes to AQMA boundaries up to December 2010.

The previous dataset, the 2010 updated GIS dataset, as described in the 2010 report (Lingard and Cooke, 2010)<sup>1</sup> was also compiled and updated on behalf of Defra by AEA as part of the UK AAQA Contract. That dataset included the information on changes to AQMA boundaries up to December 2009. Before the 2008 GIS updated dataset, the previous datasets were compiled as part of the Neighbourhood Statistics on Ambient Air Quality Contract (RMP/2035).

Previous datasets have been used for a variety of Defra studies assessing compliance with EU legislation and public exposure to poor air quality. There is an ongoing need for the dataset to be maintained and updated to reflect changes in AQMA declarations each year.

The 2008-10 datasets are available from Defra's GIS unit by contacting Carol Hrynkiewicz (Carol.Hrynkiewicz@defra.gsi.gov.uk). The GIS datasets can be opened and viewed using specialised GIS software. The dataset is also available in Published Map document Format (PMF). The PMF form of the GIS dataset can also be opened and viewed in ArcReader (http://www.esri.com/software/arcgis/arcreader/index.html), a free, easy-to-use desktop mapping application that allows users to view, explore, and print maps. The datasets for 2005-07 are available through the Office of National Statistics Neighbourhood Statistics website (http://www.neighbourhood.statistics.gov.uk/ – select 'Topics – Download and select tables' and navigate to 'Physical Environment' to find the AQMA dataset).

Changes to the UK AQMAs are described in this report and maps showing the locations of the AQMAs in the UK in 2010 are provided. A list of all UK AQMAs in 2010 and details of the methodology applied to compile the dataset are provided in the Appendices of this report.

## 1.2 Dataset copyright

The AQMAs that have been digitized using the OS raster maps retain the OS copyright inherent in the raster maps (© Crown copyright. All rights reserved Defra, Licence number 100022861 [2011]). Defra's GIS division will distribute this dataset and provide a user license for Ordnance Survey derived data, which explains the limitations of its use. The text in the License agreement reads: "You may only use the Data for your own internal business use that is use of Data for the internal administration and operation of your business and not for any commercial purpose, and not for financial profit or gain. Financial gain would include any profit whether direct or indirect, or benefit from the use or publication of the Data in any form".

<sup>&</sup>lt;sup>1</sup> Lingard, J.J.N., and Cooke, S.L.: 2010 Updated GIS Dataset of Air Quality Management Areas. AEA Report number AEAT/ENV/R/2997, 2010. http://uk-air.defra.gov.uk/reports/cat09/1101131212\_2010\_Updated\_GIS\_Dataset\_of\_Air\_Quality\_Management\_Areas.pdf

## 1.3 Data gaps and future updates

All the Local Authorities contacted in 2011 as part of this work responded and provided sufficient data to enable generation of a shapefile(s) describing the extent and location of the AQMA(s) within their boundaries.

In 2010 three Local Authorities were unable to provide sufficient data to allow generation of a shapefile(s) describing the extent and location of the AQMA(s) within their boundaries. These were: Cornwall Council, West Berkshire Council, and Wyre Forest District Council. This year these Local Authorities were contacted and provided sufficient information. These missing shapefiles have been added to the GIS dataset as part of the 2011 update. Compilation of an updated dataset is recommended next year.

## 1.4 Maps

The information contained within the Bureau Veritas-Transport & Travel Research Ltd. AQMA archive database (previously maintained by the University of Western England) was used to derive a list of local authorities in which the AQMAs had changed in some way since the preparation of the 2010 update (Lingard and Cooke, 2010).

**41 Local Authorities** declared new AQMAs or amended their existing AQMAs in 2010 and **6 Local Authorities** revoked some or all of their AQMAs. These Local Authorities were contacted to request a GIS dataset describing the location and boundary of their AQMA(s). Table 1 provides a list of Local Authorities who declared AQMAs or amended existing AQMAs in 2010. Table 2 provides a list of Local Authorities who revoked some or all their AQMAs in 2010.

Table 1 Newly declared or amended AQMAs in 2010.

Local Authority	AQMA ID(s)
Aberdeen City Council	684, 685
Babergh District Council	635
Ballymena Borough Council	647
Bath & North East Somerset Council	650
Bromsgrove District Council	645, 646
Cardiff County Council	13, 687
Cheshire East	641, 642, 643
City and County of Swansea	82
Cornwall Council	585
Derbyshire Dales District Council	629
East Hampshire District Council	651
East Hertfordshire District Council	663
Edinburgh City Council	686
Elmbridge Borough Council	636, 640, 639, 637, 638
Falkirk Council	631, 632, 630
Forest of Dean District Council	654
Gloucester City Council	627
Gravesham Borough Council	633, 634
Harrogate Borough Council	671, 672
Horsham District Council	674
Leeds City Council	665
Medway Council	660, 661, 659
Newry and Mourne District Council	662
North East Lincolnshire Council	653

Table 1.1 (cont) Newly declared or amended AQMAs in 2010

Local Authority	AQMA ID(s)
Nottingham City Council	112, 113
Oxford City Council	666
Poole Borough Council	664
Rochford District Council	652
Rotherham Metropolitan Borough Council	648
Sheffield City Council	51
South Gloucestershire District Council	657, 656, 655
South Lakeland District Council	128, 673
Southampton Council	373, 554
St Edmundsbury Borough Council	668
Stratford on Avon District Council	669
Thanet District Council	667
West Berkshire Council	588
West Lancashire District Council	628
Worthing Borough Council	649
Wyre Forest District Council	606
York City Council	644

Table 2 Revoked AQMAs in 2010.

Local Authority	AQMA ID(s)
Broadland District Council	570
Cardiff County Council	12, 14
Central Bedfordshire	316
Medway Council	87, 233, 234, 235, 236, 237
Oxford City Council	45, 352
Tewkesbury BC	367

Maps showing the locations of the UK AQMAs in 2010 are shown Figure 1.2 to Figure 1.9. The AQMA\_IDs of each AQMA within the mapped area are shown on each Figure. Appendix 1 provides a look-up table containing further attribute information, e.g., Local Authority name, and AQMA title.

Figure 1.1 Map showing all UK AQMAs.

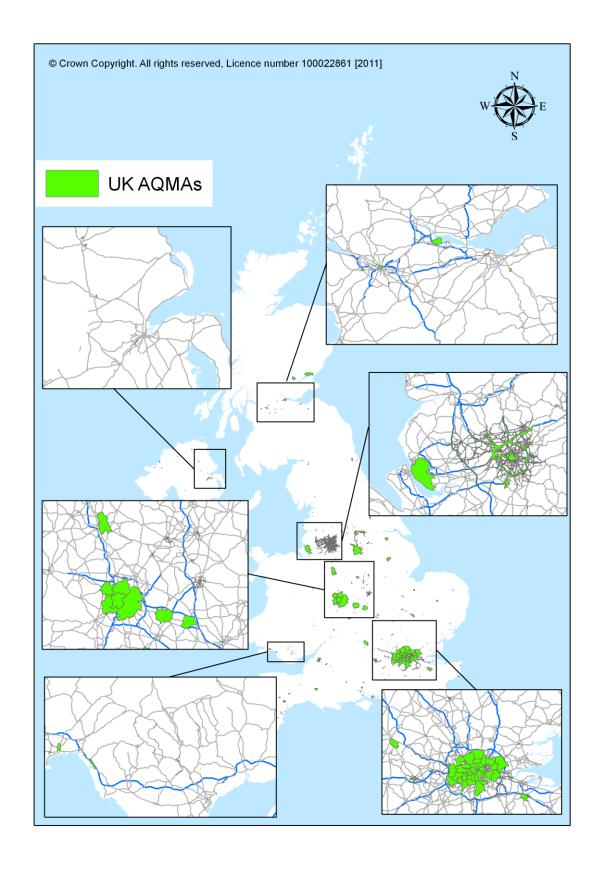


Figure 1.2 AQMAs in London and the surrounding area.

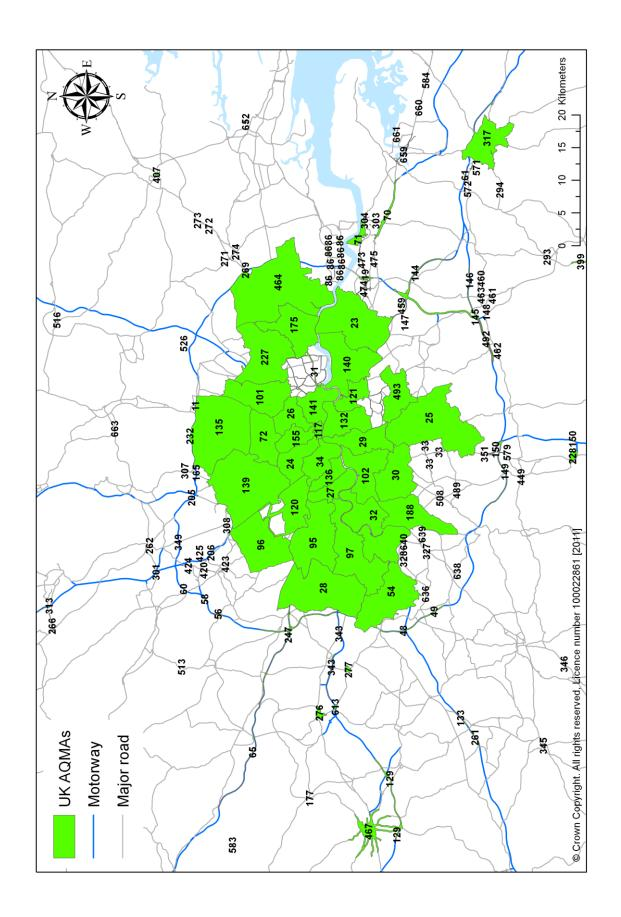


Figure 1.3 AQMAs of Liverpool, Blackburn, Cheshire East, Cheshire West & Chester, Preston, South Ribble, Warrington, Burnley, Calderdale, Sefton, St. Helens and the Greater Manchester area.

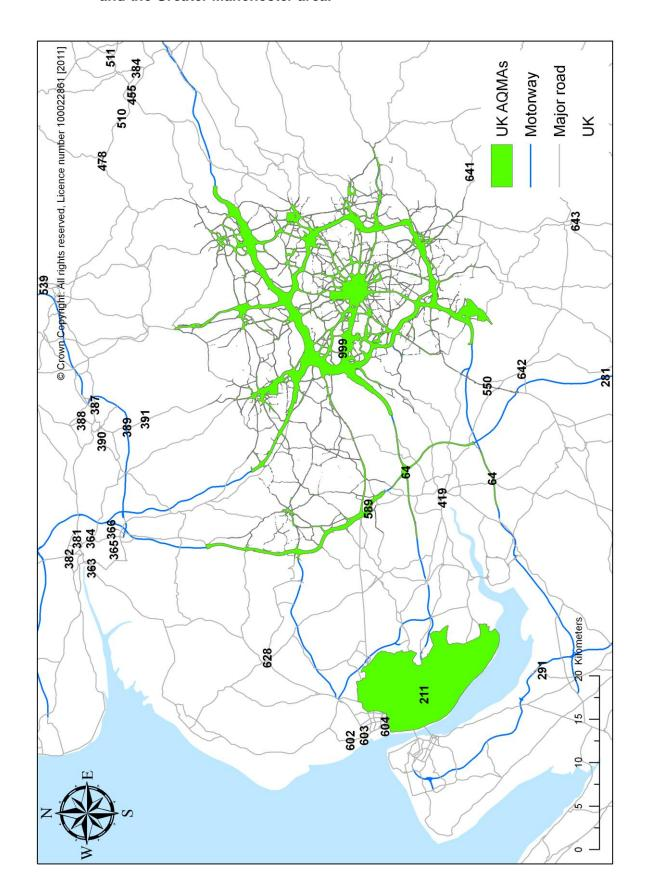


Figure 1.4 AQMAs of Birmingham, Sandwell, Walsall, Warwick, Lichfield, Cannock Chase, Dudley, North Warwickshire, Wolverhampton, South Staffordshire, Wyre Forest, Coventry, Rugby, Stratford-on-Avon, Nuneaton, Harborough and Bromsgrove.

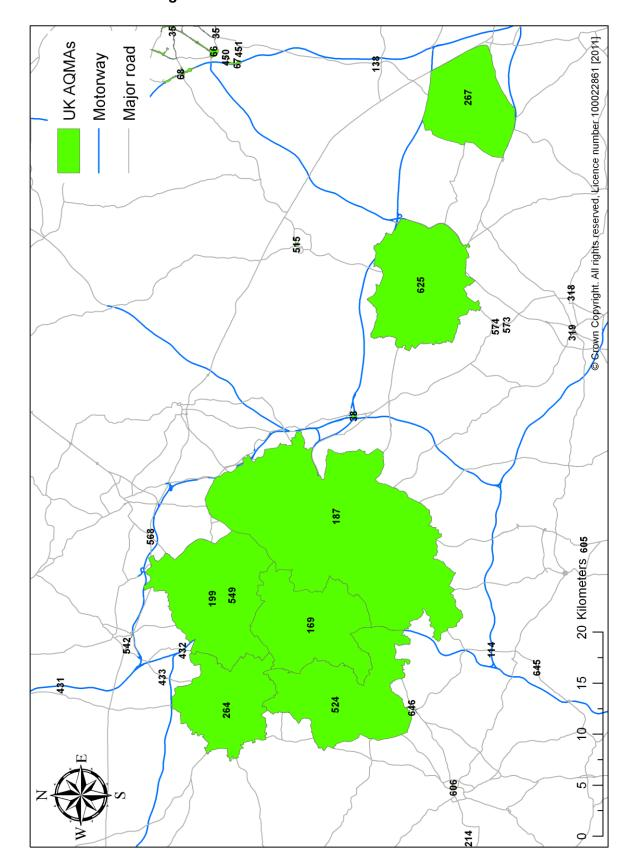


Figure 1.5 AQMAs of Bristol, Cardiff, Neath Port Talbot, Swansea, Caerphilly, Taunton, Rhondda Cynon Taff, Bath and North East Somerset, South Somerset, Wiltshire, Monmouthshire and Newport.

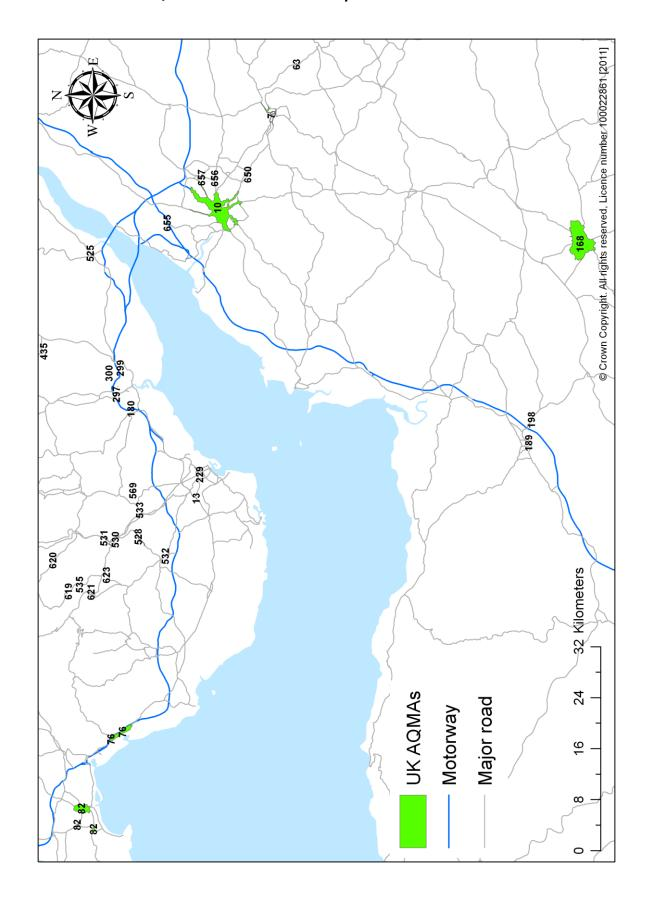


Figure 1.6 AQMAs of Glasgow, Edinburgh, Falkirk, Dundee, East Dunbartonshire, North Lanarkshire, South Lanarkshire, Perth and Kinross, Fife, Midlothian and Renfrewshire.

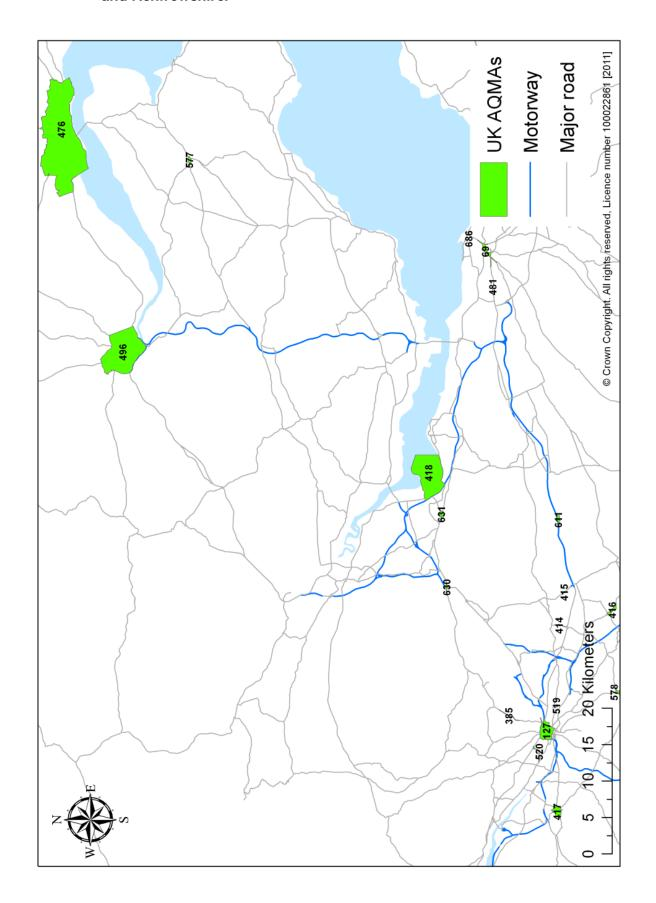


Figure 1.7 AQMAs of Antrim, Ballymena, Ballymoney, Newtonabbey and Belfast.

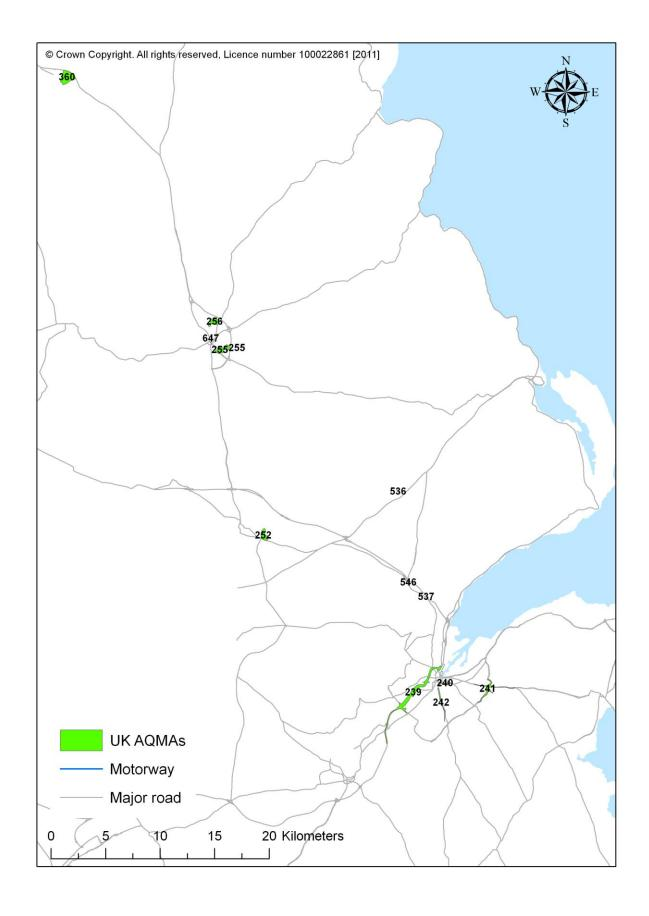


Figure 1.8 AQMAs of Leeds, Sheffield, Rotherham, Bolsover, Doncaster, Barnsley, Harrogate, York and Wakefield.

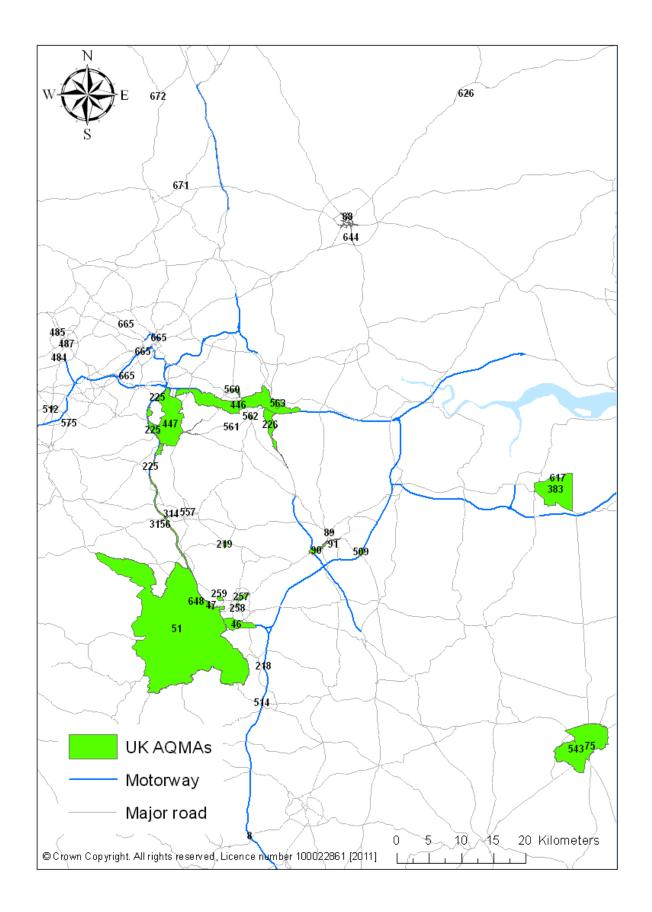
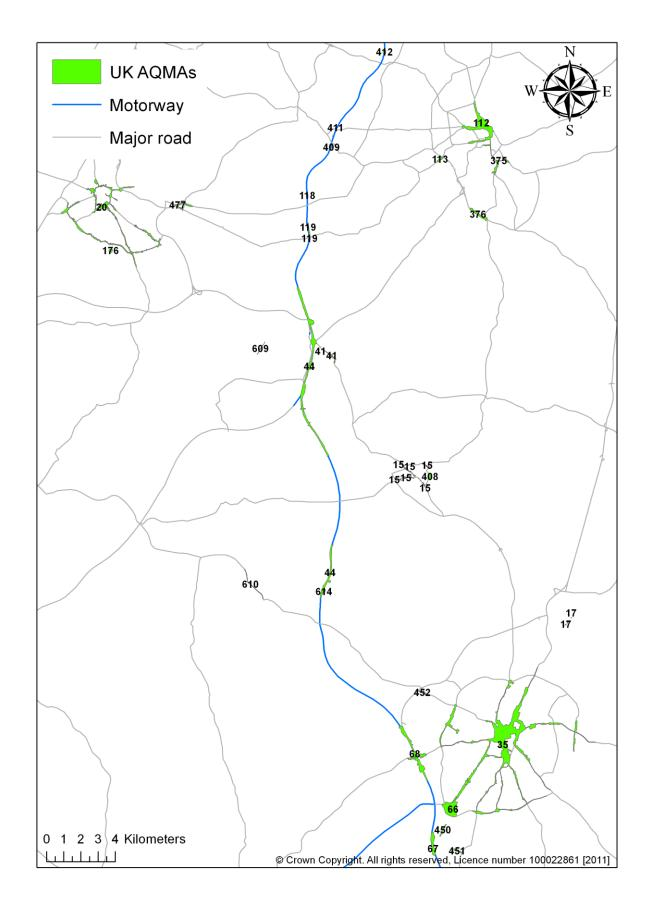


Figure 1.9 AQMAs of Leicester, Blaby, Broxtowe, Charnwood, North West Leicestershire, Derby, Erewash, Rushcliffe, and Nottingham.



## **Appendices**

Appendix 1: 2010 UK AQMA attribute information

Appendix 2: Methodology, AQMA metadata and maps

## Appendix 1 – 2010 UK AQMA attribute information

Table A.1 provides attribute information for each UK AQMA in 2010 listed by AQMA\_ID.

Table A.1 2010 UK AQMA attribute information.

AQMA_ID	LOCAL_AUTH	TITLE
1	Aberdeen City Council	Aberdeen AQMA
6	Barnsley Metropolitan Borough Council	Barnsley AQMA No.1
7	Bath & North East Somerset Council	Bath AQMA
8	Bolsover District Council	South Normanton AQMA
9	Boston Borough Council	Boston AQMA
10	Bristol City Council	Bristol AQMA
11	Broxbourne Borough Council	Broxbourne AQMA No. 1
13	Cardiff County Council	Cardiff West AQMA Ely Bridge
15	Charnwood Borough Council	Loughborough AQMA
17	Charnwood Borough Council	Syston AQMA
18	Colchester Borough Council	Colchester AQMA No.1
19	Dartford Borough Council	Dartford AQMA No.1
20	Derby City Council	Derby NO2 AQMA No.1: Ring Roads
22	Herefordshire Council	Hereford AQMA
23	Bexley, London Borough of	Bexley AQMA
24	Camden, London Borough of	Camden AQMA
25	Croydon, London Borough of	Croydon AQMA
26	Hackney, London Borough of	Hackney AQMA
27	Hammersmith & Fulham, London Borough of	Hammersmith and Fulham AQMA
28	Hillingdon, London Borough of	Hillingdon AQMA
29	Lambeth, London Borough of	Lambeth AQMA
30	Merton, London Borough of	Merton AQMA
31	Newham, London Borough of	Newham AQMA
32	Richmond, London Borough of	Richmond AQMA
33	Sutton, London Borough of	Sutton AQMA
34	Westminster, London Borough of	Westminster AQMA
35	Leicester City Council	Leicester AQMA
38	North Warwickshire Borough Council	Coleshill AQMA
41	North West Leicestershire District Council	Kegworth AQMA
44	North West Leicestershire District Council	M1 AQMA
46	Rotherham Metropolitan Borough Council	Rotherham AQMA 1 - Part1 (NO2)
47	Rotherham Metropolitan Borough Council	Rotherham AQMA 1 - Part 2 (NO2)
48	Runnymede Borough Council	Area 1
49	Runnymede Borough Council	Area 2
51	Sheffield City Council	Sheffield Citywide AQMA
54	Spelthorne Borough Council	Spelthorne AQMA

56	Three Rivers District Council	Chorley Wood NO2 AQMA
57	Three Rivers District Council	Chorleywood PM10 AQMA
58	Three Rivers District Council	Chandlers Cross NO2 AQMA
59	Three Rivers District Council	Chandlers Cross PM10 AQMA
60	Three Rivers District Council	Kings Langley NO2 AQMA
61	Tonbridge and Malling Borough Council	Tonbridge and Malling - M20 AQMA
62	Wiltshire Council	Westbury AQMA
63	Wiltshire Council	Bradford-on-Avon AQMA
64	Warrington Borough Council	Warrington AQMA No.1
65	Wycombe District Council	Wycombe AQMA
66	Blaby District Council	AQMA 1
67	Blaby District Council	AQMA 2
68	Blaby District Council	AQMA 3
69	Edinburgh City Council	Edinburgh AQMA No.1
70	Gravesham Borough Council	Gravesham A2 AQMA
71	Gravesham Borough Council	Northfleet Industrial Area AQMA
72	Haringey, London Borough of	Haringey AQMA
75	Lincoln City Council	Lincoln AQMA
76	Neath & Port Talbot County Borough	Neath Port Talbot AQMA
	Council	Taibach/Margam
82	City and County of Swansea	Swansea AQMA 2010
86	Thurrock Council	Thurrock AQMA
88	York City Council	York AQMA No.1
89	Doncaster Metropolitan Borough Council	AQMA No.1
90	Doncaster Metropolitan Borough Council	AQMA No.2
91	Doncaster Metropolitan Borough Council	AQMA No.3
95	Ealing, London Borough of	Ealing AQMA
96	Harrow, London Borough of	Harrow AQMA
97	Hounslow, London Borough of	Hounslow AQMA
101	Waltham Forest, London Borough of	Waltham Forest AQMA
102	Wandsworth, London Borough of	Wandsworth AQMA
104	Wiltshire Council	City Centre AQMA
112	Nottingham City Council	AQMA No.2
113	Nottingham City Council	AQMA No.3
114	Bromsgrove District Council	Lickley End AQMA
117	Corporation of the City of London	City of London AQMA
118	Erewash Borough Council	AQMA No.1
119	Erewash Borough Council	AQMA No.2
120	Brent, London Borough of	Brent AQMA
121	Lewisham, London Borough of	Lewisham AQMA
122	South Kesteven District Council	No.1
123	South Kesteven District Council	No.2
124	South Kesteven District Council	No.3
125	South Kesteven District Council	No.4
126	Stoke-on-Trent City Council	Stoke AQMA
127	Glasgow City Council	Glasgow City Centre AQMA
	- Cacgow City Courion	Jacogow Oity Contilo / (wivi/

400	0 11 1 1 1 1 1 1 1 1 1 1 1 1 1 1 1 1 1	14 1 1 4 0 4 4
128	South Lakeland District Council	Kendal AQMA
129	Wokingham District Council	Wokingham AQMA
130	Fenland District Council	Wisbech AQMA No.1 (SO2)
131	Fenland District Council	Wisbech AQMA No.2 (PM10)
132	Southwark, London Borough of	Southwark AQMA
133	Surrey Health District Council	Surrey Heath AQMA
135	Enfield, London Borough of	Enfield AQMA
136	Kensington & Chelsea, Royal Borough of	Kensington and Chelsea AQMA
138	Harborough District Council	Lutterworth AQMA
139	Barnet, London Borough of	Barnet AQMA
140	Greenwich, London Borough of	Greenwich AQMA
141	Tower Hamlets, London Borough of	Tower Hamlets AQMA
144	Sevenoaks District Council	AQMA No.1 (M20)
145	Sevenoaks District Council	AQMA No.2 (M25)
146	Sevenoaks District Council	AQMA No.3 (M26)
147	Sevenoaks District Council	AQMA No.4 (A20(T))
148	Sevenoaks District Council	AQMA No. 5 (Riverhead)
149	Reigate and Banstead Borough Council	,
150	Reigate and Banstead Borough Council	AQMA No.2
155	Islington, London Borough of	Islington AQMA
165	Hertsmere Borough Council	Hertsmere AQMA No. 1
167	Dover District Council	Dover Docks AQMA
168	South Somerset District Council	Yeovil AQMA
169	Sandwell Metropolitan Borough Council	Sandwell AQMA
175	Barking and Dagenham, London Borough of	Barking and Dagenham AQMA
176	Derby City Council	Derby PM10 AQMA
177	South Oxfordshire District Council	Henley AQMA
179	Northampton Borough Council	Northampton AQMA No.1
180	Newport City Council	Glasllwch AQMA
182	Newport City Council	Shaftesbury/Crindau AQMA
183	Newport City Council	St Julians AQMA
187		
188	Birmingham City Council	Birmingham AQMA
	Kingston upon Thames, Royal Borough of	Kingston upon Thames AQMA
189	Taunton Deane Borough Council	East Reach AQMA
191	Shropshire Council	AQMA No.1
192	Shropshire Council	AQMA No.2
193	Shropshire Council	AQMA No.3 (amended)
198	Taunton Deane Borough Council	Henlade AQMA
199	Walsall Metropolitan Borough Council	Walsall AQMA
204	Hertsmere Borough Council	Hertsmere AQMA No. 2
205	Hertsmere Borough Council	Hertsmere AQMA No. 3
206	Hertsmere Borough Council	Hertsmere AQMA No. 4
207	Norwich City Council	Norwich City Council AQMA No.1 (St Augustines)
208	Norwich City Council	Norwich City Council AQMA No.2 (Grapes Hill)

209	Norwich City Council	Norwich City Council AQMA No.3 (Castle AQMA)
210	Shropshire Council	Oswestry AQMA
211	Liverpool City Council	Liverpool City AQMA
214	Wyre Forest District Council	Welch Gate AQMA
218	Rotherham Metropolitan Borough Council	Rotherham AQMA 1 - Part 3 (NO2)
219	Rotherham Metropolitan Borough Council	Rotherham AQMA 2 (SO2)
220	Winchester City Council	Winchester Town Centre AQMA
221	King's Lynn and West Norfolk Borough Council	Railway Road AQMA
222	Luton Borough Council	Luton AQMA No.1
223	Hastings Borough Council	Hastings Borough Council AQMA No.1
224	Stoke-on-Trent City Council	Fenton (Burnham Street) AQMA
225	Wakefield Metropolitan District Council	M1 AQMA
226	Wakefield Metropolitan District Council	A1 AQMA
227	Redbridge, London Borough of	Redbridge AQMA
228	Reigate and Banstead Borough Council	AQMA No.3
229	Cardiff County Council	St Mary Street AQMA
230	Lancaster City Council	City of Lancaster AQMA
231	Broxbourne Borough Council	Broxbourne AQMA No. 2
232	Broxbourne Borough Council	Broxbourne AQMA No. 3
238	Newcastle City Council	AQMA No.1b (City Centre)
239	Belfast City Council	Belfast AQMA No.1
240	Belfast City Council	Belfast AQMA No.2
241	Belfast City Council	Belfast AQMA No.3
242	Belfast City Council	Belfast AQMA No.4
243	Strabane District Council	Strabane AQMA
244	Strabane District Council	Newtonstewart AQMA
245	Strabane District Council	Castlederg AQMA
246	Mid Devon District Council	Crediton AQMA
247	South Bucks District Council	South Bucks AQMA
248	Dover District Council	A20 AQMA
251	Scarborough Borough Council	Scarborough AQMA
252	Antrim Borough Council	Antrim AQMA
254	Brighton and Hove Council	Brighton AQMA
255	Ballymena Borough Council	Ballykeel AQMA
256	Ballymena Borough Council	Dunclag AQMA
257	Rotherham Metropolitan Borough	Fitzwilliam Road (NO2) AQMA
	Council	·
258	Rotherham Metropolitan Borough Council	Wellgate (NO2) AQMA
259	Rotherham Metropolitan Borough Council	Wortley Road (NO2) AQMA
260	Rotherham Metropolitan Borough Council	Fitzwilliam Road (PM10) AQMA
261	Rushmoor Borough Council	Rushmoor M3 AQMA
262	St Albans District Council	St Albans AQMA No. 1

264	Wolverhampton City Council	Wolverhampton Air Quality Management Area 2005
265	Eastleigh Borough Council	Eastleigh AQMA No.1 (A335)
266	Central Bedfordshire Council	South Bedfordshire AQMA
267	Rugby Borough Council	Rugby AQMA (NO2)
268	Brentwood Borough Council	Brentwood AQMA No.1
269	Brentwood Borough Council	Brentwood AQMA No.2
270	Brentwood Borough Council	Brentwood AQMA No.3
271	Brentwood Borough Council	Brentwood AQMA No.4
272	Brentwood Borough Council	Brentwood AQMA No.5
273	Brentwood Borough Council	Brentwood AQMA No.6
274	Brentwood Borough Council	Brentwood AQMA No.7
275	Boston Borough Council	Bargate Bridge AQMA
276	Windsor & Maidenhead, Royal Borough of	Maidenhead AQMA
277	Windsor & Maidenhead, Royal Borough of	Windsor AQMA
278	Shropshire Council	Bridgnorth AQMA
279	West Oxfordshire District Council	Chipping Norton AQMA
280	West Oxfordshire District Council	Witney AQMA
281	Cheshire East	Congleton AQMA No.1 (Cranage)
282	Cheshire East	Congleton AQMA No.2 (West Road, Congleton)
284	Cheshire East	Congleton AQMA No.4 (The A34 and A54)
285	Wiltshire Council	Wilton Road AQMA
290	Exeter City Council	Exeter AQMA
291	Cheshire West and Chester Council	Whitby Rd/Station Rd AQMA
292	Tonbridge and Malling Borough Council	Tonbridge and Malling - Ditton AQMA
293	Tonbridge and Malling Borough Council	Tonbridge and Malling - Tonbridge High Street AQMA
294	Tonbridge and Malling Borough Council	Tonbridge and Malling - Wateringbury AQMA
297	Newport City Council	Malpas Road AQMA
298	Newport City Council	Caerleon Road AQMA
299	Newport City Council	Royal Oak Hill AQMA
300	Newport City Council	Caerleon High Street AQMA
301	St Albans District Council	St Albans AQMA No. 2
302	Breckland District Council	Breckland AQMA
303	Gravesham Borough Council	Gravesham A227 Wrotham Road/ B261 Old Road West AQ
304	Gravesham Borough Council	Gravesham A226 One-way system AQMA
305	Gravesham Borough Council	Gravesham B262/B261 Pelham Arms Junction AQMA
306	Northumberland Council	Blyth Valley AQMA
307	Hertsmere Borough Council	Hertsmere AQMA No. 5
308	Hertsmere Borough Council	Hertsmere AQMA No. 6
309	New Forest District Council	Lyndhurst AQMA

310	New Forest District Council	Totton AQMA
311	Cambridge City Council	Cambridge AQMA
312	Torbay Borough Council	Hele Road AQMA
313	Luton Borough Council	Luton AQMA No.2
314	Barnsley Metropolitan Borough Council	Barnsley AQMA No.2A
315	Barnsley Metropolitan Borough Council	Barnsley AQMA No.2B
317	Maidstone Borough Council	Maidstone Town AQMA
318	Warwick District Council	Leamington Spa AQMA
319	Warwick District Council	Warwick AQMA (Amended 2008)
324	Barnsley Metropolitan Borough Council	Barnsley AQMA No.3
325	Kingston-upon-Hull City Council	Hull AQMA No.1(A)
326	Gateshead Metropolitan Borough Council	Gateshead AQMA No.1 (Town Centre)
327	Elmbridge Borough Council	Esher AQMA
328	Elmbridge Borough Council	Walton Road, Molesey AQMA
329	Portsmouth City Council	Portsmouth AQMA No.1
330	Portsmouth City Council	Portsmouth AQMA No.2
331	Portsmouth City Council	Portsmouth AQMA No.3
332	Portsmouth City Council	Portsmouth AQMA No.4
333	Portsmouth City Council	Portsmouth AQMA No.5
334	Portsmouth City Council	Portsmouth AQMA No.6
335	Portsmouth City Council	Portsmouth AQMA No.7
336	Portsmouth City Council	Portsmouth AQMA No.8
337	Portsmouth City Council	Portsmouth AQMA No.9
338	Portsmouth City Council	Portsmouth AQMA No.10
339	Portsmouth City Council	Portsmouth AQMA No.11
340	Portsmouth City Council	Portsmouth AQMA No.12
341	Portsmouth City Council	Portsmouth AQMA No.13
342	Aylesbury Vale District Council	Tring Road AQMA
343	Slough Borough Council	Slough AQMA No.1
344	Slough Borough Council	Slough AQMA No.2:
345	Waverley Borough Council	Waverley AQMA No.1 - Farnham
346	Waverley Borough Council	Waverley AQMA No.2 - Godalming
347	Waverley Borough Council	Waverley AQMA No.3 - Hindhead
348	Blackpool Borough Council	Blackpool AQMA
349	St Albans District Council	St Albans AQMA No. 7
350	Reigate and Banstead Borough Council	AQMA No.4
351	Reigate and Banstead Borough Council	AQMA No.5
353	Plymouth City Council	AQMA No.1
354	Plymouth City Council	AQMA No.2
355	Plymouth City Council	AQMA No.3
356	South Hams District Council	A38 AQMA
357	Northampton Borough Council	Northampton AQMA No. 2
358	Northampton Borough Council	Northampton AQMA No.3
360	Ballymoney Borough Council	Ballymoney AQMA
362	Derry City Council	Derry AQMA
363	South Ribble Borough Council	AQMA No.1
364	South Ribble Borough Council	AQMA No.2

	T	T 1
365	South Ribble Borough Council	AQMA No.3
366	South Ribble Borough Council	AQMA No.4
368	Southampton Council	AQMA No.1 (Bevois Valley)
369	Southampton Council	AQMA No.2 (Bitterne Road West)
370	Southampton Council	AQMA No.3 (Winchester Road)
371	Southampton Council	AQMA No.4 (Town Quay)
372	Southampton Council	AQMA No.5 (Redbridge Road)
373	Southampton Council	AQMA No.6 (Romsey Road)
373	Southampton Council	AQMA No.6 (Romsey Road)
374	Bolsover District Council	Barlborough AQMA No.1
375	Rushcliffe Borough Council	AQMA No.1
376	Rushcliffe Borough Council	AQMA No.2
378	Gloucester City Council	Barton Street AQMA
379	Gloucester City Council	Priory Road AQMA
381	Preston Borough Council	AQMA No. 1
382	Preston Borough Council	AQMA No.2
383	North Lincolnshire Council	Scunthorpe AQMA
384	Calderdale Metropolitan Borough Council	Calderdale AQMA No.1
385	East Dunbartonshire Council	Kirkintilloch Road AQMA
386	South Northamptonshire Council	Towcester AQMA
387	Blackburn with Darwen Borough Council	AQMA 1 - Intack
388	Blackburn with Darwen Borough Council	AQMA 2 - Bastwell
389	Blackburn with Darwen Borough Council	AQMA 3 - A666 between Robert Street and Wraith Str
390	Blackburn with Darwen Borough Council	AQMA 4 - Witton
391	Blackburn with Darwen Borough Council	AQMA 5 - Earcroft
394	Newcastle City Council	AQMA No.5 (Gosforth)
395	Teignbridge District Council	Teignmouth AQMA
396	Teignbridge District Council	Newton Abbot AQMA
397	Teignbridge District Council	Dawlish AQMA
398	Teignbridge District Council	Kingskerswell AQMA
399	Tunbridge Wells Borough Council	A26 AQMA
400	Huntingdonshire District Council	Huntingdon AQMA
401	Huntingdonshire District Council	St Neots AQMA
402	Adur District Council	Shoreham AQMA
403	Adur District Council	Southwick AQMA
404	Lewes District Council	Lewes Town Centre AQMA
405	Carlisle City Council	A7 AQMA
406	New Forest District Council	Fawley AQMA
407	Chelmsford Borough Council	Chelmsford AQMA
408	Charnwood Borough Council	Great Central Railway AQMA
409	Broxtowe Borough Council	Broxtowe AQMA No.1
410	Broxtowe Borough Council	Broxtowe AQMA No.2
411	Broxtowe Borough Council	Broxtowe AQMA No.3

412	Broxtowe Borough Council	Broxtowe AQMA No.4
413	Cornwall Council	Kerrier AQMA
414	North Lanarkshire Council	Coatbridge AQMA
415	North Lanarkshire Council	Chapelhall AQMA
416	North Lanarkshire Council	Motherwell AQMA
417	Renfrewshire Council	Paisley AQMA (amended)
418	Falkirk Council	,
419		Grangemouth AQMA
420	Warrington Borough Council Watford Borough Council	Warrington AQMA No.2 AQMA No.1 (St Albans Rd)
420	Watford Borough Council	AQMA No.2 (Vicarage Rd)
421	Watford Borough Council	AQMA No.3 (Aldenham Road)
423	Š	AQMA No.4 (Chalk Hill)
424	Watford Borough Council Watford Borough Council	AQMA No.5 (A405/Horseshoe Lane)
425	-	,
431	Watford Borough Council South Staffordshire District Council	AQMA No.6 (M1/Meriden) AQMA No.1 (Woodbank)
		,
432	South Staffordshire District Council South Staffordshire District Council	AQMA No.2 (Bursnips) AQMA No.3 (Featherstone)
434	South Staffordshire District Council	,
435	Monmouthshire Council	AQMA No.4 (Wedges Mills) Usk AQMA
436	Limavady Borough Council Herefordshire Council	Dungiven AQMA
		Bargates (Leominster) AQMA Fareham AQMA
438	Fareham Borough Council	Bournemouth AQMA No.1
440	Bournemouth Borough Council South Oxfordshire District Council	
441	Ipswich Borough Council	Wallingford AQMA Ipswich AQMA No.1
442	Ipswich Borough Council	Ipswich AQMA No.2
443	Ipswich Borough Council	Ipswich AQMA No.3
444	Canterbury City Council	Canterbury AQMA No.1
445	Thanet District Council	Birchington AQMA
446	Wakefield Metropolitan District Council	M62 AQMA
447	Wakefield Metropolitan District Council	Wakefield City AQMA
448	Reigate and Banstead Borough Council	AQMA No.6
449	Reigate and Banstead Borough Council	AQMA No.9
450	Blaby District Council	AQMA 4A
451	Blaby District Council	AQMA 4B
452	Blaby District Council	AQMA 5
453	Eastleigh Borough Council	Eastleigh AQMA No.2 (M3)
454	Eastleigh Borough Council	Eastleigh AQMA No.3
455	Calderdale Metropolitan Borough	Calderdale AQMA No.2
400	Council	Odiacidale AgiviA No.2
456	Fenland District Council	Wisbech AQMA No.3 (NO2)
457	Huntingdonshire District Council	Brampton AQMA
458	Huntingdonshire District Council	Hemingford to Fenstanton (A14) AQMA
459	Sevenoaks District Council	AQMA No. 8 (Swanley Town Centre)
460	Sevenoaks District Council	AQMA No.9 (Seal High Street)
461	Sevenoaks District Council	AQMA No.10 (Sevenoaks High Street)
462	Sevenoaks District Council	AQMA No.11 (Westerham Town

		Centre)
463	Sevenoaks District Council	AQMA No.12 (Sevenoaks Bat & Ball)
464	Havering, London Borough of	Havering AQMA
465	Fenland District Council	Whittlesey AQMA No.1 (SO2)
466	Suffolk Coastal District Council	Woodbridge AQMA
		<del>                                     </del>
467	Reading Borough Council	Reading AQMA
473	Dartford Borough Council	Dartford AQMA No.2
474	Dartford Borough Council	Dartford AQMA No.3
475	Dartford Borough Council	Dartford AQMA No.4
476	Dundee City Council	Dundee AQMA
477	Derby City Council	Derby NO2 AQMA No.2: A52
478	Calderdale Metropolitan Borough Council	Calderdale AQMA No.3 (Hebden Bridge)
479	North East Lincolnshire Council	Immingham AQMA
480	Colchester Borough Council	Colchester AQMA No.2
481	Edinburgh City Council	Edinburgh AQMA No.2
482	South Tyneside Metropolitan Borough Council	AQMA No.1
483	South Tyneside Metropolitan Borough Council	AQMA No.2
484	Bradford City Council	AQMA No.1
485	Bradford City Council	AQMA No.2
486	Bradford City Council	AQMA No.3
487	Bradford City Council	AQMA No.4
489	Reigate and Banstead Borough Council	AQMA No.8
490	Cheshire East	Nantwich AQMA
491	Mid Devon District Council	Cullompton AQMA
492	Sevenoaks District Council	AQMA No.6 (M25-PM10)
493	Bromley Council, London Borough of	Bromley AQMA
494	Carlisle City Council	AQMA No.2
495	West Dorset District Council	Chideock AQMA
496	Perth & Kinross Council	Perth AQMA
497	Uttlesford District Council	Uttlesford AQMA No.1
498	Uttlesford District Council	Uttlesford AQMA No.2
499	Uttlesford District Council	Uttlesford AQMA No.3
500	Peterborough Council	AQMA No.1
501	East Staffordshire Borough Council	Burton-Upon-Trent AQMA No.1
502	East Staffordshire Borough Council	Burton-Upon-Trent AQMA No.2
503	South Cambridgeshire District Council	A14 Corridor AQMA
504	Chichester District Council	Chichester (St Pancras) AQMA
505	Chichester District Council  Chichester District Council	Chichester (Orchard St) AQMA
506	Chichester District Council	Chichester (Stockbridge Roundabout)
		AQMA
507	Wychavon District Council	Port Street (Evesham) AQMA
508	Epsom & Ewell Borough Council	Ewell AQMA
509	Doncaster Metropolitan Borough Council	AQMA No.4
510	Calderdale Metropolitan Borough Council	Calderdale AQMA No.4 (Luddendenfoot)

511	Calderdale Metropolitan Borough Council	Calderdale AQMA No.5 (Stump Cross)
512	Calderdale Metropolitan Borough Council	Calderdale AQMA No.6 (Brighouse)
513	Chiltern District Council	Chesham AQMA
514	Bolsover District Council	Barlborough AQMA No.2
515	Nuneaton and Bedworth Borough Council	Leicester Road Gyratory AQMA
516	East Hertfordshire District Council	Bishops Stortford AQMA
517	Vale of White Horse District Council	Abingdon AQMA
519	Glasgow City Council	Parkhead Cross AQMA
520	Glasgow City Council	Byres Rd/Dumbarton Rd AQMA
521	Dover District Council	High Street/Ladywell AQMA
522	Wiltshire Council	London Road AQMA
523	Fareham Borough Council	Portland Street AQMA
524	Dudley Metropolitan Borough Council	Dudley AQMA
525	Monmouthshire Council	Chepstow AQMA
526	Epping Forest District Council	Epping Forest AQMA
527	Torbay Borough Council	Brixham AQMA
528	Rhondda-Cynon-Taff Council	Tonteg-Church Village-Llantwit Fardre (A473) AQMA
529	Rhondda-Cynon-Taff Council	Aberdare Town Centre AQMA
530	Rhondda-Cynon-Taff Council	Broadway AQMA
531	Rhondda-Cynon-Taff Council	Cilfynydd AQMA
532	Rhondda-Cynon-Taff Council	Mwyndy AQMA
533	Rhondda-Cynon-Taff Council	Nantgarw AQMA
534	Rhondda-Cynon-Taff Council	Pontypridd Town Centre AQMA
535	Rhondda-Cynon-Taff Council	Tylorstown AQMA
536	Newtownabbey Borough Council	AQMA No.2 (Ballyclare)
537	Newtownabbey Borough Council	AQMA No.3 (Elmfield)
538	Lancaster City Council	Carnforth AQMA
539	Burnley Borough Council	Duke Bar AQMA
540	Dungannon District Council	Church Street AQMA
541	Powys County Council	New Road (Newtown) AQMA
542	Cannock Chase District Council	Cannock Chase AQMA
543	Lincoln City Council	Lincoln PM10 AQMA
544	Northampton Borough Council	Northampton AQMA No.4
545	Midlothian Council	Pathhead AQMA
546	Newtownabbey Borough Council	AQMA No.4 (Sandyknowes)
547	Cheshire East	Congleton AQMA No.5 (Lower Heath)
548	Cheshire East	Congleton AQMA No.6 (Sandbach)
549	Walsall Metropolitan Borough Council	Chuckery AQMA (PM10)
550	Cheshire East	Chester Road AQMA
551	Vale of White Horse District Council	Botley AQMA
552	Aylesbury Vale District Council	Friarage Road AQMA
553	Aylesbury Vale District Council	Stoke Road AQMA
554	Southampton Council	AQMA No.7 (Millbrook Road West)
555	Southampton Council	AQMA No.8 (Commercial Road)
556	Gateshead Metropolitan Borough	Gateshead AQMA No.2 (Birtley)

	10 "	
	Council	5 1 401411 4
557	Barnsley Metropolitan Borough Council	Barnsley AQMA No.4
558	Barnsley Metropolitan Borough Council	Barnsley AQMA No.5
559	Cotswold District Council	Birdlip AQMA
560	Wakefield Metropolitan District Council	Castleford AQMA
561	Wakefield Metropolitan District Council	Featherstone AQMA
562	Wakefield Metropolitan District Council	Pontefract AQMA
563	Wakefield Metropolitan District Council	Knottingley AQMA
564	Carlisle City Council	AQMA No.3
565	Carlisle City Council	AQMA No.4
566	Carlisle City Council	AQMA No.5
567	Carlisle City Council	AQMA No.6
568	Lichfield City Council	A5 Muckley Corner AQMA (no.1)
569	Caerphilly County Borough Council	Caerphilly Town Centre AQMA
570	Broadland District Council	Upper Hellesdon AQMA
571	Tonbridge and Malling Borough Council	Tonbridge and Malling - Aylesford AQMA
572	Tonbridge and Malling Borough Council	Tonbridge and Malling - Larkfield AQMA
573	Warwick District Council	Warwick Road (Kenilworth) AQMA
574	Warwick District Council	New Street (Kenilworth) AQMA
575	Kirklees Metropolitan Council	Kirklees AQMA
576	Cheshire East	Nantwich Road AQMA (Crewe)
577	Fife Council	Bonnygate AQMA
578	South Lanarkshire Council	Whirlies Roundabout AQMA
579	Reigate and Banstead Borough Council	AQMA No.10
580	Armagh City Council	Armagh AQMA
581	Milton Keynes Borough Council	Olney AQMA
582	Forest Heath District Council	Newmarket AQMA
583	South Oxfordshire District Council	Watlington AQMA
584	Swale Borough Council	Newington AQMA
585	Cornwall Council	Bodmin AQMA
586	Cheltenham Borough Council	Cheltenham AQMA
587	Tewkesbury Borough Council	Tewkesbury Town Centre AQMA
588	West Berkshire Council	Newbury AQMA
589	St Helens Metropolitan Borough Council	M6 AQMA (No.1)
590	St Helens Metropolitan Borough Council	Newton High Street AQMA (No.2)
591	Suffolk Coastal District Council	Dooley Inn AQMA
592	Northampton Borough Council	Northampton AQMA No.5
593	Northampton Borough Council	Northampton AQMA No.6
594	Northampton Borough Council	Northampton AQMA No.7
595	Northampton Borough Council	Northampton AQMA No.8
596	Northampton Borough Council	Northampton AQMA No.9
597	Northampton Borough Council	Northampton AQMA No.10
598	Northampton Borough Council	Northampton AQMA No.11
599	Worcester City Council	Bridge Street/Dolday AQMA
600	Worcester City Council	Lowesmoor/Rainbow Hill AQMA

601 Worcester City Council Newtown Road AQMA 602 Sefton Metropolitan Borough Council AQMA 1 603 Sefton Metropolitan Borough Council AQMA 2 604 Sefton Metropolitan Borough Council AQMA 3 605 Stratford on Avon District Council Kidderminster (Ring Road) AQMA 606 Wyre Forest District Council Kidderminster (Ring Road) AQMA 607 South Hams District Council Inybridge AQMA 608 South Hams District Council Inybridge AQMA 609 North West Leicestershire District Council Castle Donnington AQMA 610 North West Leicestershire District Council Council 611 North Lanarkshire Council Harthill AQMA 612 Wyre Borough Council Chapel Street AQMA 613 Windsor & Maidenhead, Royal Borough of Council Chapel Street AQMA 614 North West Leicestershire District Council Chapel Street AQMA 615 Cheshire West and Chester Council Chester AQMA 616 Cheshire West and Chester Council Low Santon AQMA 617 North Lincolnshire Council Low Santon AQMA 618 Bedford Borough Council Bedford Town Centre AQMA 619 Rhondda-Cynon-Taff Council Ferndale AQMA 620 Rhondda-Cynon-Taff Council Mountain Ash Town Centre AQMA 621 Rhondda-Cynon-Taff Council Nightingales Bush AQMA 622 Rhondda-Cynon-Taff Council Nightingales Bush AQMA 623 Rhondda-Cynon-Taff Council Cymmer AQMA 624 Lancaster City Council Galgate AQMA 625 Coventry City Council Painswick Road AQMA 626 Ryedale District Council Painswick Road AQMA 627 Gloucester City Council Painswick Road AQMA 628 West Lancashire District Council Gravesham Borough Council Gravesham Berrough Council Falkirk AQMA 630 Falkirk Council Falkirk AQMA (Hourly Mean) 631 Falkirk Council Falkirk AQMA (Hourly Mean) 632 Babergh District Council Gravesham Echo Junction AQMA 633 Gravesham Borough Council Hinchley Wood AQMA 634 Elmbridge Borough Council Hinchley Wood AQMA 635 Babergh District Council Hinchley Wood AQMA 646 Elmbridge Borough Council Hinchley Wood AQMA 647 Cheshire East Knutsford AQMA 648 Bromsgrove District Council Hagley AQMA 649 Cheshire East Founcil Hagley AQMA 640 Bromsgrove District Council Hagley AQMA 641 Cheshire East Founcil Hag			
Sefton Metropolitan Borough Council 604 Sefton Metropolitan Borough Council 605 Stratford on Avon District Council 606 Wyre Forest District Council 607 South Hams District Council 608 South Hams District Council 609 North West Leicestershire District 609 North West Leicestershire District 6000 North West Leicestershire District 6001 North West Leicestershire District 6001 North West Leicestershire District 6002 Council 6003 North West Leicestershire District 6004 North West Leicestershire District 6005 North West Leicestershire District 6006 North West Leicestershire District 6007 North Lanarkshire Council 608 Harthill AQMA 609 North West Leicestershire District 609 North West Leicestershire District 6008 North West Leicestershire District 6009 North West Leicestershire District 6010 North Lanarkshire Council 6011 North Lanarkshire Council 6012 Wyre Borough Council 6013 Windsor & Maidenhead, Royal Borough 6014 North West Leicestershire District 6015 Cheshire West and Chester Council 6016 Cheshire West and Chester Council 6017 North Lincolnshire Council 6018 Bedford Borough Council 6019 Rhondda-Cynon-Taff Council 6020 Rhondda-Cynon-Taff Council 6030 Rhondda-Cynon-Taff Council 6031 Rhondda-Cynon-Taff Council 6032 Rhondda-Cynon-Taff Council 6033 Rhondda-Cynon-Taff Council 6034 Rhondda-Cynon-Taff Council 6034 Rhondda-Cynon-Taff Council 6034 Rhondda-Cynon-Taff Council 6036 Ryedale District Council 6037 Rhondda-Cynon-Taff Council 6038 Rhondda-Cynon-Taff Council 6039 Rhondda-Cynon-Taff Council 6040 Rhondsa-Cynon-Taff Council 6050 Ryedale District Council 6060 Ryedale District Council 6070 Painswick Road AQMA 6070 Falkirk Council 6080 Ryedale District Council 6080 R	601	Worcester City Council	Newtown Road AQMA
605 Setton Metropolitan Borough Council 606 Stratford on Avon District Council 606 Wyre Forest District Council 607 South Hams District Council 608 South Hams District Council 609 North West Leicestershire District Council 610 North West Leicestershire District Council 611 North Lanarkshire Council 612 Wyre Borough Council 613 Windsor & Maidenhead, Royal Borough 614 North West Leicestershire District Council 615 Cheshire West and Chester Council 616 Cheshire West and Chester Council 617 North Lincolnshire Council 618 Bedford Borough Council 619 Rhondda-Cynon-Taff Council 620 Rhondda-Cynon-Taff Council 621 Rhondda-Cynon-Taff Council 622 Rhondda-Cynon-Taff Council 623 Rhondda-Cynon-Taff Council 624 Lancaster City Council 625 Coventry City Council 626 Ryedale District Council 627 Glouester City Council 628 Ryedale District Council 639 Residend Borough Council 640 Residend Borough Council 650 Rhondda-Cynon-Taff Council 661 Rhondda-Cynon-Taff Council 662 Rhondda-Cynon-Taff Council 663 Rhondda-Cynon-Taff Council 664 Lancaster City Council 665 Coventry City Council 666 Ryedale District Council 676 Ryedale District Council 677 Glouester City Council 678 Residend Borough Council 689 Derbyshire Dales District Council 690 Falkirk Council 691 Relikrik Council 693 Gravesham Borough Council 694 Gravesham Borough Council 695 Coventry City-Wide AQMA 696 Derbyshire Dales District Council 696 Falkirk Council 697 Falkirk Council 698 Relikrik Council 699 Derbyshire Dales District Council 690 Falkirk Council 691 Falkirk Council 692 Berbyshire Dales District Council 693 Gravesham Borough Council 694 Gravesham Borough Council 695 Relikrik Council 696 Relikrik Council 697 Falkirk Council 698 Relikrik Council 699 Derbyshire Dales District Council 690 Falkirk Council 691 Falkirk Council 691 Falkirk Council 692 Derbyshire Dales District Council 693 Gravesham Borough Council 694 Gravesham Borough Council 695 Relikrik Council 696 Relikrik Council 697 Falkirk Council 698 Relikrik Council 698 Relikrik Council 699 Relikrik Council 699 Relikri	602	Sefton Metropolitan Borough Council	AQMA 1
605 Stratford on Avon District Council Studley AQMA 606 Wyre Forest District Council Kidderminster (Ring Road) AQMA 607 South Hams District Council Inybridge AQMA 608 South Hams District Council Totnes AQMA 609 North West Leicestershire District Council Totnes AQMA 609 North West Leicestershire District Council Council Council Council Council 610 North West Leicestershire District Council Harthill AQMA 611 North Lanarkshire Council Harthill AQMA 612 Wyre Borough Council Chapel Street AQMA 613 Windsor & Maidenhead, Royal Borough 614 North West Leicestershire District Council Chapel Street AQMA 615 Cheshire West and Chester Council Low Santon AQMA 616 Cheshire West and Chester Council Low Santon AQMA 617 North Lincolnshire Council Low Santon AQMA 618 Bedford Borough Council Bedford Town Centre AQMA 619 Rhondda-Cynon-Taff Council Ferndale AQMA 620 Rhondda-Cynon-Taff Council Llwynypia AQMA 621 Rhondda-Cynon-Taff Council Llwynypia AQMA 622 Rhondda-Cynon-Taff Council Llwynypia AQMA 623 Rhondda-Cynon-Taff Council Cymmer AQMA 624 Lancaster City Council Galgate AQMA 625 Coventry City Council Galgate AQMA 626 Ryedale District Council Malton AQMA 627 Gloucester City Council Malton AQMA 628 West Lancashire District Council Ormskirk AQMA 629 Derbyshire Dales District Council Painswick Road AQMA 630 Falkirk Council Falkirk AQMA (Annual Mean) 631 Falkirk Council Falkirk AQMA (Annual Mean) 632 Falkirk Council Gravesham Borough Council Gravesham Parrock Street AQMA 633 Gravesham Borough Council Hampton Count AQMA 634 Elmbridge Borough Council Hinchley Wood AQMA 635 Babergh District Council Hinchley Wood AQMA 640 Elmbridge Borough Council Hinchley Wood AQMA 641 Elmbridge Borough Council Hinchley Wood AQMA 642 Cheshire East Knutsford AQMA 643 Cheshire East Knutsford AQMA 644 Cheshire East Macclesfield AQMA 645 Bromsgrove District Council Stoke Heath AQMA	603	Sefton Metropolitan Borough Council	AQMA 2
606         Wyre Forest District Council         Kidderminster (Ring Road) AQMA           607         South Hams District Council         Ivybridge AQMA           608         South Hams District Council         Totnes AQMA           609         North West Leicestershire District         Castle Donnington AQMA           610         North West Leicestershire District         Coalville AQMA           611         North Lanarkshire Council         Harthill AQMA           612         Wyre Borough Council         Chapel Street AQMA           613         Windsor & Maidenhead, Royal Borough of         Bray/M4 AQMA           614         North West Leicestershire District Council         Copt Oak AQMA           615         Cheshire West and Chester Council         Chester AQMA           617         North Lincolnshire Council         Low Santon AQMA           618         Bedford Borough Council         Bedford Town Centre AQMA           619         Rhondda-Cynon-Taff Council         Mountain Ash Town Centre AQMA           620         Rhondda-Cynon-Taff Council         Liwynypia AQMA           621         Rhondda-Cynon-Taff Council         Liwynypia AQMA           622         Rhondda-Cynon-Taff Council         Liwynypia AQMA           623         Rhondda-Cynon-Taff Council         Cyntree AQMA	604	Sefton Metropolitan Borough Council	AQMA 3
607         South Hams District Council         Nybridge AQMA           608         South Hams District Council         Totnes AQMA           609         North West Leicestershire District         Castle Donnington AQMA           610         North West Leicestershire District         Coalville AQMA           611         North West Leicestershire District         Coalville AQMA           612         Wyre Borough Council         Chapel Street AQMA           613         Windsor & Maidenhead, Royal Borough of         Bray/M4 AQMA           614         North West Leicestershire District         Copt Oak AQMA           6015         Cheshire West and Chester Council         Chester AQMA           616         Cheshire West and Chester Council         Low Santon AQMA           617         North Lincolnshire Council         Low Santon AQMA           618         Bedford Borough Council         Bedford Town Centre AQMA           619         Rhondda-Cynon-Taff Council         Mountain Ash Town Centre AQMA           620         Rhondda-Cynon-Taff Council         Llwynypia AQMA           621         Rhondda-Cynon-Taff Council         Llwynypia AQMA           622         Rhondda-Cynon-Taff Council         Cymmer AQMA           623         Rhondda-Cynon-Taff Council         Mightingales Bush AQMA<	605	Stratford on Avon District Council	Studley AQMA
South Hams District Council   Totnes AQMA	606	Wyre Forest District Council	Kidderminster (Ring Road) AQMA
North West Leicestershire District Council   Council   Council   Council   Council   Council   Council   Council   Council   Harthill AQMA   Council   Harthill AQMA   Council   Chapel Street AQMA   Windsor & Maidenhead, Royal Borough   Bray/M4 AQMA   Council   Chapel Street AQMA   Bray/M4 AQMA   Council   Chapel Street AQMA   Council   Chapel Street AQMA   Council   Chester AQMA   Council   Low Santon AQMA   Council   Chester AQMA   Council	607	South Hams District Council	Ivybridge AQMA
Council North West Leicestershire District Council Harthill AQMA Council North Lanarkshire Council Harthill AQMA Chapel Street AQMA  Street AQMA  Mindsor & Maidenhead, Royal Borough of Harthill AQMA Chapel Street AQMA  Bray/M4 AQMA  Council Cheshire West Leicestershire District Controll Chester AQMA  Council Cheshire West and Chester Council Low Santon AQMA  Bedford Borough Council Bedford Town Centre AQMA  Rhondda-Cynon-Taff Council Ferndale AQMA  Rhondda-Cynon-Taff Council Liwynypia AQMA  Rhondda-Cynon-Taff Council Liwynypia AQMA  Rhondda-Cynon-Taff Council Cymmer AQMA  Rhondda-Cynon-Taff Council Cymmer AQMA  Casa Rhondda-Cynon-Taff Council Coventry City-Wide AQMA  Casa Rhondda-Cynon-Taff Council Coventry City-Wide AQMA  Casa Rhondda-Cynon-Taff Council Coventry City-Wide AQMA  Casa Ryedale District Council Malton AQMA  Casa Ryedale District Council Coventry City-Wide AQMA  Caravesham Borough Council Coventry City-Wide AQMA  Caravesham Borough Council Coventry Coventry Coventry Coventry Coventry Coventry Coventry Coventry Co	608	South Hams District Council	Totnes AQMA
Council North Lanarkshire Council Harthill AQMA 612 Wyre Borough Council Chapel Street AQMA 613 Windsor & Maidenhead, Royal Borough Bray/M4 AQMA of 614 North West Leicestershire District Council Cheshire West and Chester Council Chester AQMA 617 North Lincolnshire Council Low Santon AQMA 618 Bedford Borough Council Bedford Town Centre AQMA 619 Rhondda-Cynon-Taff Council Ferndale AQMA 620 Rhondda-Cynon-Taff Council Liwynypia AQMA 621 Rhondda-Cynon-Taff Council Cymmer AQMA 622 Rhondda-Cynon-Taff Council Cymmer AQMA 623 Rhondda-Cynon-Taff Council Cymmer AQMA 624 Lancaster City Council Coventry City-Wide AQMA 625 Coventry City Council Coventry City-Wide AQMA 626 Ryedale District Council Malton AQMA 627 Gloucester City Council Capara Malton AQMA 628 West Lancashire District Council Cymmer AQMA 630 Falkirk Council Banknock & Haggs AQMA 631 Falkirk Council Falkirk AQMA (Annual Mean) 632 Falkirk Council Falkirk AQMA (Hourly Mean) 633 Gravesham Borough Council Gravesham Parrock Street AQMA 634 Gravesham Borough Council Weybridge AQMA 635 Babergh District Council Weybridge Borough Council Gravesham Parrock Street AQMA 636 Elmbridge Borough Council Hinchley Wood AQMA 641 Cheshire East Knutsford AQMA 642 Cheshire East Macclesfield AQMA 643 Cheshire East Macclesfield AQMA 644 York City Council Stoke Heath AQMA	609		Castle Donnington AQMA
612 Wyre Borough Council Chapel Street AQMA 613 Windsor & Maidenhead, Royal Borough of 614 North West Leicestershire District Council 615 Cheshire West and Chester Council 616 Cheshire West and Chester Council 617 North Lincolnshire Council 618 Bedford Borough Council 619 Rhondda-Cynon-Taff Council 619 Rhondda-Cynon-Taff Council 620 Rhondda-Cynon-Taff Council 621 Rhondda-Cynon-Taff Council 622 Rhondda-Cynon-Taff Council 623 Rhondda-Cynon-Taff Council 624 Lancaster City Council 625 Coventry City Council 626 Ryedale District Council 627 Gloucester City Council 628 West Lancashire District Council 629 Derbyshire Dales District Council 630 Falkirk Council 631 Falkirk Council 632 Falkirk Council 633 Gravesham Borough Council 634 Gravesham Borough Council 655 Gravesham Borough Council 666 Ryedale District Council 676 Gravesham Borough Council 677 Gloucester City Council 688 West Lancashire District Council 680 Falkirk Council 690 Falkirk Council 691 Falkirk AQMA 692 Derbyshire Dales District Council 693 Falkirk Council 694 Falkirk Council 695 Falkirk Council 696 Falkirk Council 697 Falkirk AQMA (Annual Mean) 697 Falkirk Council 698 Falkirk Council 699 Falkirk Council 690 Falkirk AQMA (Hourly Mean) 690 Falkirk Council 691 Falkirk AQMA (Hourly Mean) 692 Falkirk Council 693 Gravesham Borough Council 694 Gravesham Echo Junction AQMA 695 Babergh District Council 696 Weybridge AQMA 697 Elmbridge Borough Council 698 Hampton Court AQMA 699 Elmbridge Borough Council 699 Hampton Court AQMA 690 Elmbridge Borough Council 690 Hampton Court AQMA 691 Elmbridge Borough Council 690 Hampton Court AQMA 693 Elmbridge Borough Council 690 Hinchley Wood AQMA 691 Elmbridge Borough Council 691 Hampton Court AQMA 693 Elmbridge Borough Council 694 Cheshire East 694 Cheshire East 790 FAQMA	610		Coalville AQMA
613 Windsor & Maidenhead, Royal Borough of 614 North West Leicestershire District Council 615 Cheshire West and Chester Council Low Santon AQMA 617 North Lincolnshire Council Low Santon AQMA 618 Bedford Borough Council Bedford Town Centre AQMA 619 Rhondda-Cynon-Taff Council Ferndale AQMA 620 Rhondda-Cynon-Taff Council Mountain Ash Town Centre AQMA 621 Rhondda-Cynon-Taff Council Liwynypia AQMA 622 Rhondda-Cynon-Taff Council Nightingales Bush AQMA 623 Rhondda-Cynon-Taff Council Nightingales Bush AQMA 624 Lancaster City Council Galgate AQMA 625 Coventry City Council Coventry City-Wide AQMA 626 Ryedale District Council Malton AQMA 627 Gloucester City Council Painswick Road AQMA 628 West Lancashire District Council Ormskirk AQMA 629 Derbyshire Dales District Council Cubeley AQMA 630 Falkirk Council Banknock & Haggs AQMA 631 Falkirk Council Falkirk AQMA (Hourly Mean) 632 Falkirk Council Gravesham Borough Council Gravesham Parrock Street AQMA 633 Gravesham Borough Council Gravesham Echo Junction AQMA 634 Gravesham Borough Council Gravesham Echo Junction AQMA 635 Babergh District Council Weybridge AQMA 636 Elmbridge Borough Council Hampton Court AQMA 637 Elmbridge Borough Council Hampton Court AQMA 638 Elmbridge Borough Council Hampton Court AQMA 639 Elmbridge Borough Council Hinchley Wood AQMA 640 Elmbridge Borough Council Hinchley Wood AQMA 641 Cheshire East Knutsford AQMA 642 Cheshire East Macclesfield AQMA 643 Cheshire East Macclesfield AQMA 644 York City Council Stoke Heath AQMA	611	North Lanarkshire Council	Harthill AQMA
of  North West Leicestershire District Copt Oak AQMA Council  Cheshire West and Chester Council  Chester AQMA  North Lincolnshire Council  Bedford Town Centre AQMA  18 Bedford Borough Council  Rhondda-Cynon-Taff Council  Ralpate AQMA  Coventry City-Wide AQMA  Coventry City-Wide AQMA  Regelae District Council  Rallston AQMA  Regelae AQMA  Regelae District Council  Regelae AQMA  Rege	612	Wyre Borough Council	Chapel Street AQMA
Council Cheshire West and Chester Council Chester AQMA Low Santon AQMA Bedford Borough Council Bedford Town Centre AQMA Rhondda-Cynon-Taff Council Ferndale AQMA Rhondda-Cynon-Taff Council Llwynypia AQMA Bedinda-Cynon-Taff Council Llwynypia AQMA Casa Rhondda-Cynon-Taff Council Llwynypia AQMA Lancaster City Council Coventry City-Wide AQMA Casa Ryedale District Council Ryedale District Council Casa West Lancashire District Council Casa Rhondda-Cynonil Casa Rhondda-Cynonil Casa Ryedale District Council Coventry City-Wide AQMA Casa Ryedale District Council Coventry City-Wide AQMA Casa Ryedale District Council Coventry City-Wide AQMA Casa Ryedale District Council Casa Ryedale District Ryedale Casa Ryedale District Ryedale Casa Ryedale District Ryedale Casa Ryedale District Ryedale Casa Ryedale Ryedale Casa R	613		Bray/M4 AQMA
617 North Lincolnshire Council 618 Bedford Borough Council 619 Rhondda-Cynon-Taff Council 620 Rhondda-Cynon-Taff Council 621 Rhondda-Cynon-Taff Council 622 Rhondda-Cynon-Taff Council 623 Rhondda-Cynon-Taff Council 624 Lancaster City Council 625 Coventry City Council 626 Ryedale District Council 627 Gloucester City Council 628 West Lancashire District Council 629 Derbyshire Dales District Council 630 Falkirk Council 631 Falkirk Council 632 Falkirk Council 633 Gravesham Borough Council 634 Gravesham Borough Council 635 Babergh District Council 636 Gravesham Borough Council 637 Elmbridge Borough Council 638 Elmbridge Borough Council 639 Belmbridge Borough Council 630 Falkirk Council 631 Falkirk Council 632 Falkirk Council 633 Gravesham Borough Council 634 Gravesham Borough Council 635 Babergh District Council 636 Elmbridge Borough Council 637 Elmbridge Borough Council 638 Elmbridge Borough Council 639 Elmbridge Borough Council 630 Falkirk Council 631 Falkirk Council 632 Falkirk Council 633 Gravesham Borough Council 644 Cheshire East 645 Bromsgrove District Council 656 Bromsgrove District Council 667 Stoke Heath AQMA	614		Copt Oak AQMA
Bedford Borough Council Bedford Town Centre AQMA Rhondda-Cynon-Taff Council Ferndale AQMA Beding Rhondda-Cynon-Taff Council Rhondda-Cynon-Taff Council Bedford Town Centre AQMA Beding Rhondda-Cynon-Taff Council Bedford Town Centre AQMA Beding Rhondda-Cynon-Taff Council Bightingales Bush AQMA Beding Rama Beding Rhondda-Cynon-Taff Council Bightingales Bush AQMA Beding Rama Beding Rhondda-Cynon-Taff Council Bightingales Bush AQMA Beding Rama Bedin	615	Cheshire West and Chester Council	Chester AQMA
619Rhondda-Cynon-Taff CouncilFerndale AQMA620Rhondda-Cynon-Taff CouncilMountain Ash Town Centre AQMA621Rhondda-Cynon-Taff CouncilLlwynypia AQMA622Rhondda-Cynon-Taff CouncilNightingales Bush AQMA623Rhondda-Cynon-Taff CouncilCymmer AQMA624Lancaster City CouncilGalgate AQMA625Coventry City CouncilCoventry City-Wide AQMA626Ryedale District CouncilMalton AQMA627Gloucester City CouncilPainswick Road AQMA628West Lancashire District CouncilOrmskirk AQMA629Derbyshire Dales District CouncilCubeley AQMA630Falkirk CouncilBanknock & Haggs AQMA631Falkirk CouncilFalkirk AQMA (Annual Mean)632Falkirk CouncilFalkirk AQMA (Hourly Mean)633Gravesham Borough CouncilGravesham Parrock Street AQMA634Gravesham Borough CouncilGravesham Echo Junction AQMA635Babergh District CouncilSudbury AQMA636Elmbridge Borough CouncilWeybridge AQMA637Elmbridge Borough CouncilHampton Court AQMA638Elmbridge Borough CouncilCobham AQMA640Elmbridge Borough CouncilHinchley Wood AQMA641Cheshire EastDisley AQMA642Cheshire EastMacclesfield AQMA643Cheshire EastMacclesfield AQMA644York City CouncilYork AQMA No.2645Bromsgrove District CouncilStoke	617	North Lincolnshire Council	Low Santon AQMA
Rhondda-Cynon-Taff Council Rhondda-Cynon-Taff Co	618	Bedford Borough Council	Bedford Town Centre AQMA
Rhondda-Cynon-Taff Council Cymmer AQMA Cymrer AQ	619	Rhondda-Cynon-Taff Council	Ferndale AQMA
Rhondda-Cynon-Taff Council Rhondda-Cynon-Taff Council Rhondda-Cynon-Taff Council Cymmer AQMA Lancaster City Council Coventry City-Wide AQMA Coventry Coventry City-Wide AQMA C	620	Rhondda-Cynon-Taff Council	Mountain Ash Town Centre AQMA
Rhondda-Cynon-Taff Council Cymmer AQMA Lancaster City Council Galgate AQMA Coventry City-Wide AQMA Ryedale District Council Malton AQMA Coventry City-Wide AQMA Coventry City-Wide AQMA Ryedale District Council Coventry City-Wide AQMA Coventry City	621	Rhondda-Cynon-Taff Council	Llwynypia AQMA
624Lancaster City CouncilGalgate AQMA625Coventry City CouncilCoventry City-Wide AQMA626Ryedale District CouncilMalton AQMA627Gloucester City CouncilPainswick Road AQMA628West Lancashire District CouncilOrmskirk AQMA629Derbyshire Dales District CouncilCubeley AQMA630Falkirk CouncilBanknock & Haggs AQMA631Falkirk CouncilFalkirk AQMA (Annual Mean)632Falkirk CouncilFalkirk AQMA (Hourly Mean)633Gravesham Borough CouncilGravesham Parrock Street AQMA634Gravesham Borough CouncilGravesham Echo Junction AQMA635Babergh District CouncilSudbury AQMA636Elmbridge Borough CouncilWeybridge AQMA637Elmbridge Borough CouncilHampton Court AQMA638Elmbridge Borough CouncilCobham AQMA639Elmbridge Borough CouncilWalton AQMA640Elmbridge Borough CouncilWalton AQMA641Cheshire EastDisley AQMA642Cheshire EastKnutsford AQMA643Cheshire EastMacclesfield AQMA644York City CouncilYork AQMA No.2645Bromsgrove District CouncilStoke Heath AQMA	622	Rhondda-Cynon-Taff Council	Nightingales Bush AQMA
Coventry City Council Coventry City-Wide AQMA Ryedale District Council Malton AQMA G27 Gloucester City Council Painswick Road AQMA G28 West Lancashire District Council Ormskirk AQMA G29 Derbyshire Dales District Council G30 Falkirk Council Banknock & Haggs AQMA G31 Falkirk Council Falkirk AQMA (Annual Mean) G32 Falkirk Council G33 Gravesham Borough Council G34 Gravesham Borough Council G35 Babergh District Council Sudbury AQMA G36 Elmbridge Borough Council Hampton Court AQMA G37 Elmbridge Borough Council G38 Elmbridge Borough Council G39 Elmbridge Borough Council Hinchley Wood AQMA C40 Elmbridge Borough Council Walton AQMA G41 Cheshire East Cheshire East Macclesfield AQMA C44 York City Council Stoke Heath AQMA C56 Bromsgrove District Council Stoke Heath AQMA C57 AQMA C68 Cheshire East C58 AQMA C69 Cheshire East C69 AQMA C69 Cheshire East C70 AQMA C60 Cheshire East C60 AQMA C60 AQMA C60 Cheshire East C60 AQMA	623	Rhondda-Cynon-Taff Council	Cymmer AQMA
626Ryedale District CouncilMalton AQMA627Gloucester City CouncilPainswick Road AQMA628West Lancashire District CouncilOrmskirk AQMA629Derbyshire Dales District CouncilCubeley AQMA630Falkirk CouncilBanknock & Haggs AQMA631Falkirk CouncilFalkirk AQMA (Annual Mean)632Falkirk CouncilFalkirk AQMA (Hourly Mean)633Gravesham Borough CouncilGravesham Parrock Street AQMA634Gravesham Borough CouncilGravesham Echo Junction AQMA635Babergh District CouncilSudbury AQMA636Elmbridge Borough CouncilWeybridge AQMA637Elmbridge Borough CouncilHampton Court AQMA638Elmbridge Borough CouncilCobham AQMA639Elmbridge Borough CouncilHinchley Wood AQMA640Elmbridge Borough CouncilWalton AQMA641Cheshire EastDisley AQMA642Cheshire EastKnutsford AQMA643Cheshire EastMacclesfield AQMA644York City CouncilYork AQMA No.2645Bromsgrove District CouncilStoke Heath AQMA	624	Lancaster City Council	Galgate AQMA
Gloucester City Council  Painswick Road AQMA  West Lancashire District Council  Ormskirk AQMA  Cubeley AQMA  Cubeley AQMA  Banknock & Haggs AQMA  Falkirk Council  Falkirk AQMA (Annual Mean)  Falkirk Council  Falkirk AQMA (Hourly Mean)  Gravesham Borough Council  Gravesham Parrock Street AQMA  Gravesham Borough Council  Gravesham Echo Junction AQMA  Babergh District Council  Weybridge AQMA  Elmbridge Borough Council  Hampton Court AQMA  Elmbridge Borough Council  Cobham AQMA  Elmbridge Borough Council  Hinchley Wood AQMA  Elmbridge Borough Council  Hinchley Wood AQMA  Elmbridge Borough Council  Walton AQMA  Elmbridge Borough Council  Cheshire East  Knutsford AQMA  Cheshire East  Macclesfield AQMA  York City Council  Stoke Heath AQMA	625	Coventry City Council	Coventry City-Wide AQMA
628West Lancashire District CouncilOrmskirk AQMA629Derbyshire Dales District CouncilCubeley AQMA630Falkirk CouncilBanknock & Haggs AQMA631Falkirk CouncilFalkirk AQMA (Annual Mean)632Falkirk CouncilFalkirk AQMA (Hourly Mean)633Gravesham Borough CouncilGravesham Parrock Street AQMA634Gravesham Borough CouncilGravesham Echo Junction AQMA635Babergh District CouncilSudbury AQMA636Elmbridge Borough CouncilWeybridge AQMA637Elmbridge Borough CouncilHampton Court AQMA638Elmbridge Borough CouncilCobham AQMA639Elmbridge Borough CouncilHinchley Wood AQMA640Elmbridge Borough CouncilWalton AQMA641Cheshire EastDisley AQMA642Cheshire EastKnutsford AQMA643Cheshire EastMacclesfield AQMA644York City CouncilYork AQMA No.2645Bromsgrove District CouncilStoke Heath AQMA	626	Ryedale District Council	Malton AQMA
629Derbyshire Dales District CouncilCubeley AQMA630Falkirk CouncilBanknock & Haggs AQMA631Falkirk CouncilFalkirk AQMA (Annual Mean)632Falkirk CouncilFalkirk AQMA (Hourly Mean)633Gravesham Borough CouncilGravesham Parrock Street AQMA634Gravesham Borough CouncilGravesham Echo Junction AQMA635Babergh District CouncilSudbury AQMA636Elmbridge Borough CouncilWeybridge AQMA637Elmbridge Borough CouncilHampton Court AQMA638Elmbridge Borough CouncilCobham AQMA639Elmbridge Borough CouncilHinchley Wood AQMA640Elmbridge Borough CouncilWalton AQMA641Cheshire EastDisley AQMA642Cheshire EastKnutsford AQMA643Cheshire EastMacclesfield AQMA644York City CouncilYork AQMA No.2645Bromsgrove District CouncilStoke Heath AQMA	627	Gloucester City Council	Painswick Road AQMA
Falkirk Council Falkirk Council Falkirk Council Falkirk AQMA (Annual Mean) Falkirk AQMA (Hourly Mean) Falkirk AQMA (Hourly Mean) Falkirk AQMA (Hourly Mean) Gravesham Borough Council Gravesham Parrock Street AQMA Gravesham Borough Council Gravesham Echo Junction AQMA Babergh District Council Sudbury AQMA  Elmbridge Borough Council Weybridge AQMA Falkirk AQMA (Hourly Mean) Gravesham Parrock Street AQMA Gravesham Borough Council Gravesham Echo Junction AQMA  Hampton Countion AQMA  Elmbridge Borough Council Hampton Court AQMA Falkirk AQ	628	West Lancashire District Council	Ormskirk AQMA
Falkirk Council Banknock & Haggs AQMA Falkirk Council Falkirk Council Falkirk AQMA (Annual Mean) Falkirk AQMA (Hourly Mean) Falkirk AQMA (Hourly Mean) Falkirk AQMA (Hourly Mean) Gravesham Borough Council Gravesham Echo Junction AQMA Gravesham Borough Council Sudbury AQMA Babergh District Council Sudbury AQMA Falmbridge Borough Council Weybridge AQMA Falmbridge Borough Council Hampton Court AQMA Falmbridge Borough Council Falkirk AQMA Falkirk AQMA (Hourly Mean) Falkirk AQMA Hauth AQMA Falkirk AQMA Fal	629	Derbyshire Dales District Council	Cubeley AQMA
Falkirk Council Gravesham Borough Council Gravesham Parrock Street AQMA Gravesham Borough Council Gravesham Echo Junction AQMA Gravesham Borough Council Gravesham Echo Junction AQMA Gravesham Parrock Street AQMA Gravesham Echo Junction A	630	Falkirk Council	Banknock & Haggs AQMA
Gravesham Borough Council Gravesham Parrock Street AQMA Gravesham Borough Council Gravesham Echo Junction AQMA Babergh District Council Sudbury AQMA GSB Elmbridge Borough Council Weybridge AQMA Elmbridge Borough Council Hampton Court AQMA GSB Elmbridge Borough Council Hinchley Wood AQMA Elmbridge Borough Council Hinchley Wood AQMA Elmbridge Borough Council Walton AQMA GSB Elmbridge Borough Council Walton AQMA Cheshire East Knutsford AQMA Cheshire East Macclesfield AQMA Tork City Council Stoke Heath AQMA	631	Falkirk Council	Falkirk AQMA (Annual Mean)
Gravesham Borough Council Gravesham Echo Junction AQMA Babergh District Council Sudbury AQMA G36 Elmbridge Borough Council Weybridge AQMA Elmbridge Borough Council Hampton Court AQMA G37 Elmbridge Borough Council Cobham AQMA G39 Elmbridge Borough Council Hinchley Wood AQMA G40 Elmbridge Borough Council Walton AQMA G41 Cheshire East Disley AQMA G42 Cheshire East Knutsford AQMA G43 Cheshire East Macclesfield AQMA G44 York City Council Stoke Heath AQMA	632	Falkirk Council	Falkirk AQMA (Hourly Mean)
Babergh District Council  Sudbury AQMA  Elmbridge Borough Council  Weybridge AQMA  Elmbridge Borough Council  Hampton Court AQMA  Elmbridge Borough Council  Cobham AQMA  Elmbridge Borough Council  Hinchley Wood AQMA  Elmbridge Borough Council  Walton AQMA  Elmbridge Borough Council  Cheshire East  Disley AQMA  Cheshire East  Knutsford AQMA  Cheshire East  Macclesfield AQMA  York City Council  Stoke Heath AQMA	633	Gravesham Borough Council	Gravesham Parrock Street AQMA
Elmbridge Borough Council Weybridge AQMA Elmbridge Borough Council Hampton Court AQMA Elmbridge Borough Council Cobham AQMA Elmbridge Borough Council Hinchley Wood AQMA Elmbridge Borough Council Walton AQMA Elmbridge Borough Council Walton AQMA Cheshire East Disley AQMA Cheshire East Knutsford AQMA Cheshire East Macclesfield AQMA York City Council York AQMA No.2 Bromsgrove District Council Stoke Heath AQMA	634	Gravesham Borough Council	Gravesham Echo Junction AQMA
637 Elmbridge Borough Council Hampton Court AQMA 638 Elmbridge Borough Council Cobham AQMA 639 Elmbridge Borough Council Hinchley Wood AQMA 640 Elmbridge Borough Council Walton AQMA 641 Cheshire East Disley AQMA 642 Cheshire East Knutsford AQMA 643 Cheshire East Macclesfield AQMA 644 York City Council York AQMA No.2 645 Bromsgrove District Council Stoke Heath AQMA	635	Babergh District Council	Sudbury AQMA
Elmbridge Borough Council  Elmbridge Borough Council  Cobham AQMA  Elmbridge Borough Council  Elmbridge Borough Council  Hinchley Wood AQMA  Elmbridge Borough Council  Walton AQMA  Cheshire East  Disley AQMA  Cheshire East  Knutsford AQMA  Cheshire East  Macclesfield AQMA  York City Council  Stoke Heath AQMA	636	Elmbridge Borough Council	Weybridge AQMA
Elmbridge Borough Council Cobham AQMA Elmbridge Borough Council Hinchley Wood AQMA Elmbridge Borough Council Walton AQMA Cheshire East Disley AQMA Cheshire East Knutsford AQMA Cheshire East Macclesfield AQMA York City Council York AQMA No.2 Bromsgrove District Council Stoke Heath AQMA			, ,
639 Elmbridge Borough Council Hinchley Wood AQMA 640 Elmbridge Borough Council Walton AQMA 641 Cheshire East Disley AQMA 642 Cheshire East Knutsford AQMA 643 Cheshire East Macclesfield AQMA 644 York City Council York AQMA No.2 645 Bromsgrove District Council Stoke Heath AQMA			
640 EImbridge Borough Council Walton AQMA 641 Cheshire East Disley AQMA 642 Cheshire East Knutsford AQMA 643 Cheshire East Macclesfield AQMA 644 York City Council York AQMA No.2 645 Bromsgrove District Council Stoke Heath AQMA			
641 Cheshire East Disley AQMA 642 Cheshire East Knutsford AQMA 643 Cheshire East Macclesfield AQMA 644 York City Council York AQMA No.2 645 Bromsgrove District Council Stoke Heath AQMA			
642 Cheshire East Knutsford AQMA 643 Cheshire East Macclesfield AQMA 644 York City Council York AQMA No.2 645 Bromsgrove District Council Stoke Heath AQMA	641	i	Disley AQMA
643 Cheshire East Macclesfield AQMA 644 York City Council York AQMA No.2 645 Bromsgrove District Council Stoke Heath AQMA			,
644 York City Council York AQMA No.2 645 Bromsgrove District Council Stoke Heath AQMA			
645 Bromsgrove District Council Stoke Heath AQMA			

647	Ballymena Borough Council	Linenhall Street (Ballymena AQMA No.3)
648	Rotherham Metropolitan Borough Council	Rotherham AQMA No.1 (Part 4)
649	Worthing Borough Council	Worthing AQMA
650	Bath & North East Somerset Council	Keynsham AQMA
651	East Hampshire District Council	Bordon AQMA
652	Rochford District Council	Rochford AQMA
653	North East Lincolnshire Council	Grimsby AQMA
654	Forest of Dean District Council	Lydney AQMA
655	South Gloucestershire District Council	Cribbs Causeway AQMA
656	South Gloucestershire District Council	Kingswood AQMA
657	South Gloucestershire District Council	Staple Hill AQMA
659	Medway Council	Central Medway AQMA
660	Medway Council	Rainham AQMA
661	Medway Council	Gillingham AQMA
662	Newry and Mourne District Council	Newry (Urban Centre) AQMA
663	East Hertfordshire District Council	Hertford AQMA
664	Poole Borough Council	Poole AQMA
665	Leeds City Council	Leeds AQMAs
666	Oxford City Council	The City of Oxford
667	Thanet District Council	Thanet AQMA High St, St Lawrence
668	St Edmundsbury Borough Council	St Edmundsbury Borough AQMA 2010/1
669	Stratford on Avon District Council	Stratford upon Avon District Council (No 1) 2010
671	Harrogate Borough Council	Knaresborough AQMA No1
672	Harrogate Borough Council	Ripon AQMA No1
673	South Lakeland District Council	Variation to existing Kendal AQMA
674	Horsham District Council	Horsham AQMA No1
684	Aberdeen City Council	Anderson Drive AQMA
685	Aberdeen City Council	Wellington Road AQMA
686	Edinburgh City Council	Great Junction Street AQMA
999*	Greater Manchester	Greater Manchester AQMA

<sup>\*</sup>The modelling carried out to determine the extent of the AQMAs in the Greater Manchester area was coordinated for all of the local authorities (Bolton, Bury, Manchester, Oldham, Rochdale, Salford, Stockport, Tameside, Trafford and Wigan). This resulted in the creation of one aggregated AQMA polygon (AQMA\_ID 999) encompassing all of the AQMAs in the Greater Manchester area.

## Appendix 2 – Methodology, AQMA metadata and maps

#### **Overview**

Data describing the extent and location of the new and amended AQMAs in the UK in 2010 were received in a variety of formats:

- ESRI shapefiles
- MapInfo TAB and MID/MIF files
- Adobe PDF or graphics files (e.g., JPEGs, TIFs etc).

Data in each format required processing using a different method as described below.

#### **Shapefiles**

All shapefiles were imported into ArcMap for processing. Some shapefiles were provided as polygons: these required no further processing. Some Local Authorities provided shapefiles containing polylines which were converted into polygons in ArcMap.

### MapInfo TAB and MID/MIF files

MapInfo format files were initially converted into ESRI shapefiles using the Universal Translator tool in MapInfo. Following this the shapefiles were imported into ArcMap and processed as described in the shapefile methodology.

#### **Graphics or image Files**

The boundaries of the AQMAs supplied as Adobe PDF or graphics files (e.g., JPEGs, TIFs etc) were digitised in ArcMap using shapefiles that have been prepared internally for the UK AAQA contract. The shapefiles were used as a backdrop for this digitising. These shapefiles consist of UK major roads, B roads, and minor roads across the UK in the correct coordinates.

#### Creation of the updated shapefile

Once shapefiles had been supplied or created for all the newly declared and amended AQMAs, metadata (or attributes) were assigned to each shapefile as described in Table A.2. This information was taken from the Bureau Veritas-Transport & Travel Research Ltd. AQMA archive database. Where supplementary information was required, this was obtained directly from the declaring Local Authority.

The processed shapefiles for each AQMA were assigned unique IDs (AQMA\_ID). These AQMA\_IDs are consistent with the AQMA\_IDs used in the database of AQMAs held on the Air Quality Archive (<a href="http://aqma.defra.gov.uk/maps.php">http://aqma.defra.gov.uk/maps.php</a>). The AQMA\_IDs are listed in Appendix 2.

Revoked or amended AQMAs were removed from a copy of the previous year's AQMA dataset.

All the AQMAs were then merged together with the updated previous year AQMA dataset to form the updated UK AQMA dataset.

## **AQMA** metadata and maps

The most recent dataset is available from Defra's GIS unit by contacting Carol Hrynkiewicz (Carol.Hrynkiewicz@defra.gsi.gov.uk). The GIS datasets can be opened and viewed using specialised GIS software. The dataset is also available in Published Map document Format (PMF). The PMF form of the GIS dataset can also be opened and viewed in ArcReader



(<u>http://www.esri.com/software/arcgis/arcreader/index.html</u>), a free, easy-to-use desktop mapping application that allows users to view, explore, and print maps.

The AQMA GIS dataset is composed of several file types and includes a Microsoft Database table (dBASE or .dbf file). The Database table can be opened and read in Microsoft Excel. The Database table contains complete attribute information for each UK AQMA. A list of attributes contained within the GIS database and the associated Database table are shown in Table A.2.

Table A.2 Descriptions of the field names used in the AQMA GIS dataset.

Field name	Description
LA_ID	Unique ID for each local authority
AQMA_ID	Unique ID for each AQMA
LOCAL_AUTH	Local Authority name
TITLE	AQMA name
DESCRIPTIO	Written description of the extent of the AQMA boundary
PROCESSING	Initial format of the AQMA data obtained from the Local Authority and indication of the processing method utilised
NEW_REVISE	1 to indicate that this AQMA is new or revised for the current dataset
NO2	1 to indicate that the AQMA was declared for NO <sub>2</sub>
PM10	1 to indicate that the AQMA was declared for PM <sub>10</sub>
SO2	1 to indicate that the AQMA was declared for SO <sub>2</sub>
BENZENE	1 to indicate that the AQMA was declared for Benzene
AREA_KM2	The area of each AQMA (m <sup>2</sup> )
AREA_M2	The area of each AQMA (km <sup>2</sup> )



The Gemini Building Fermi Avenue Harwell Didcot Oxfordshire OX11 0QR

Tel: 0870 190 1900 Fax: 0870 190 6318

www.aeat.co.uk