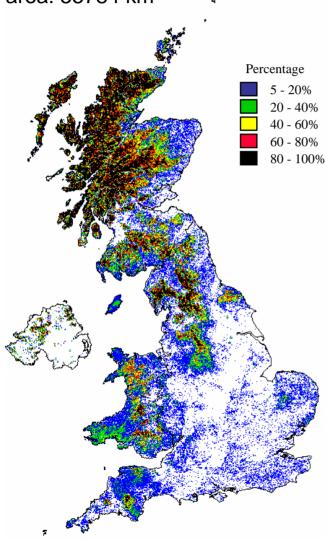
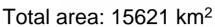
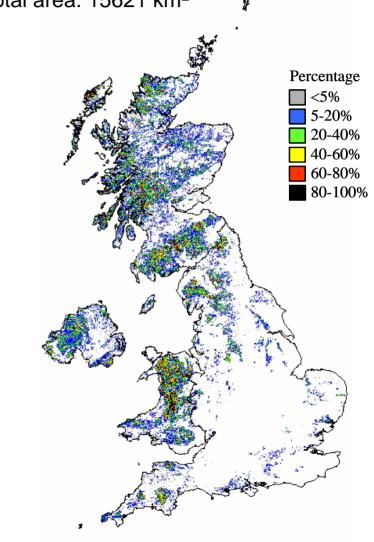
2001 Ecosystem: Acid grassland

Total area: 55784 km<sup>2</sup>

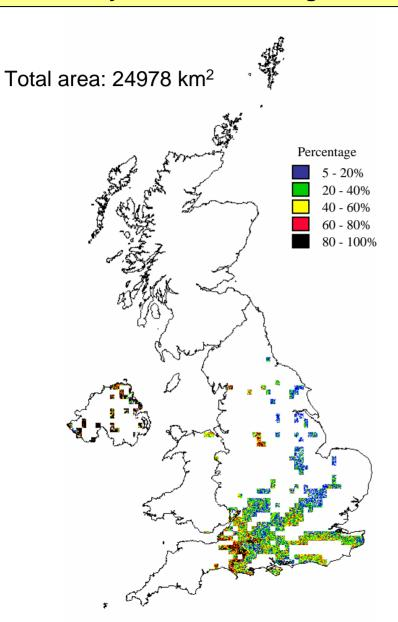


2003 Broad Habitat: Acid grassland (wet & dry acid grassland combined)

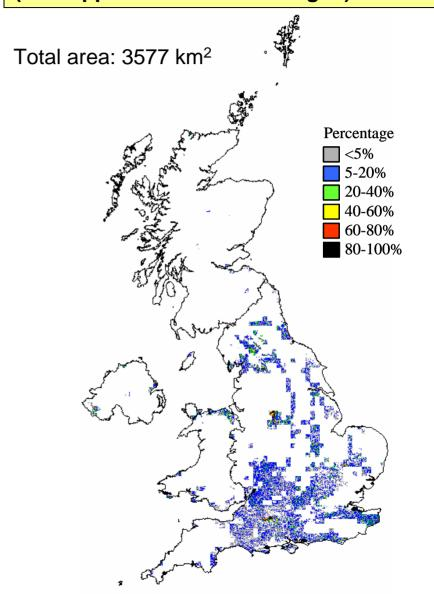




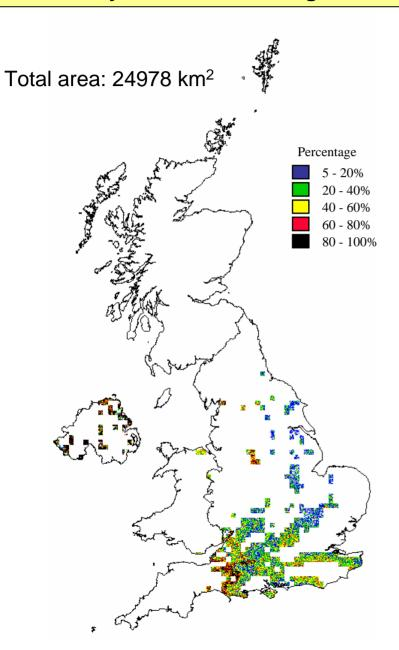
## 2001 Ecosystem: Calcareous grassland



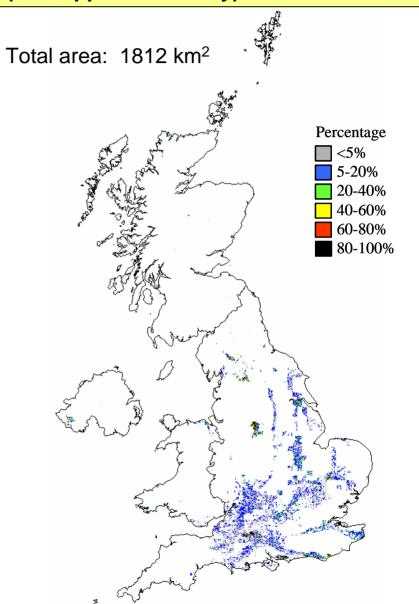
2003 Broad Habitat: Calcareous grassland (as mapped for nutrient nitrogen)



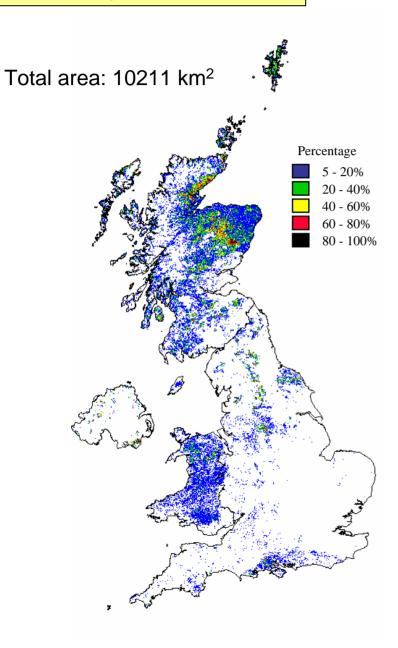
2001 Ecosystem: Calcareous grassland



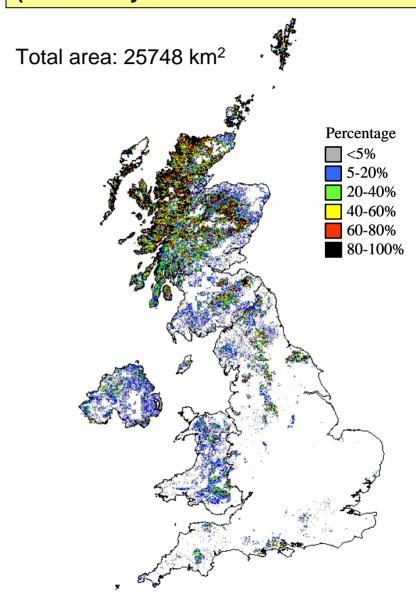
2003 Broad Habitat: Calcareous grassland (as mapped for acidity)



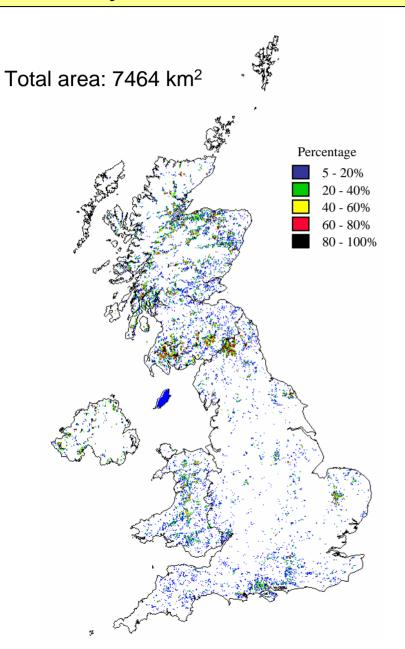
2001 Ecosystem: Heathland



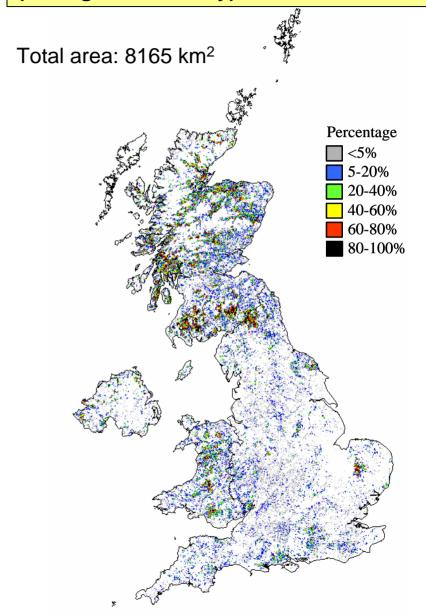
2003 Broad Habitat: Dwarf shrub heath (wet and dry dwarf shrub heath combined)



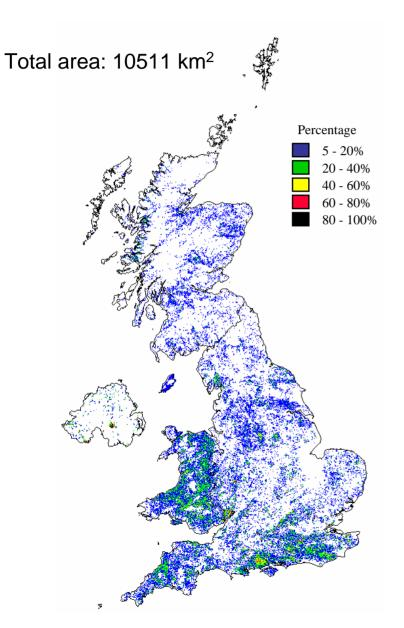
2001 Ecosystem: Coniferous woodland



2003 Broad Habitat: Coniferous woodland (managed areas only)



2001 Ecosystem: Deciduous woodland



2003 Broad Habitat: Broadleaved, mixed & yew woodland (managed broadleaved woodland only)

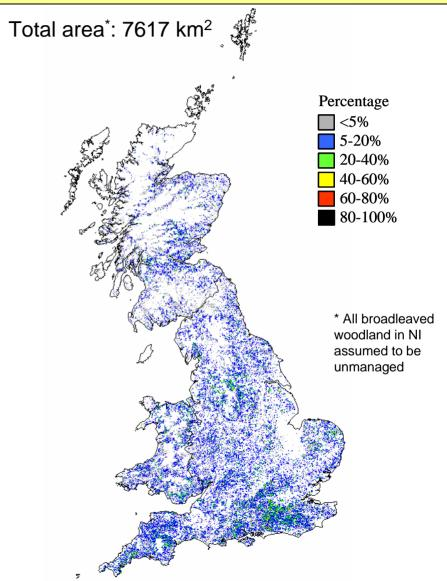
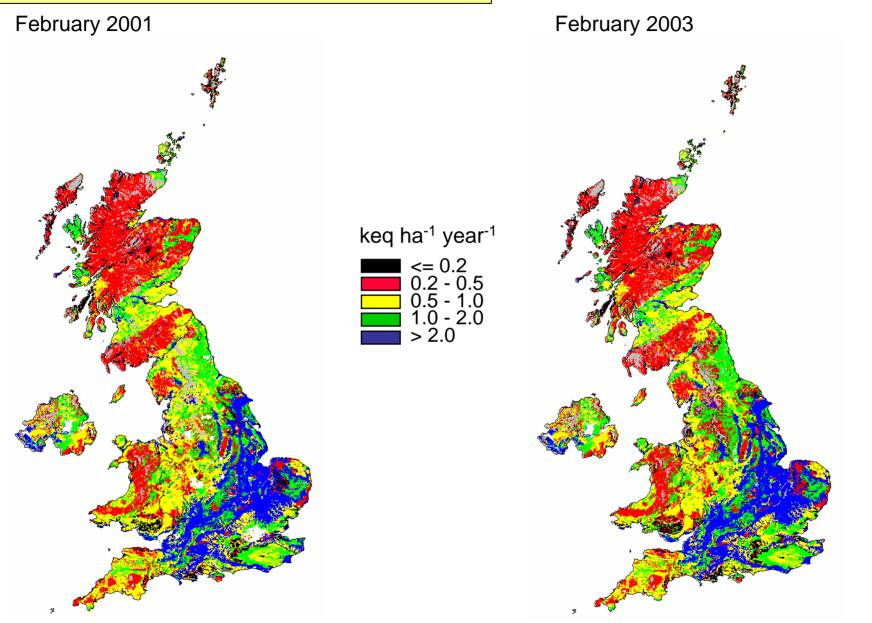
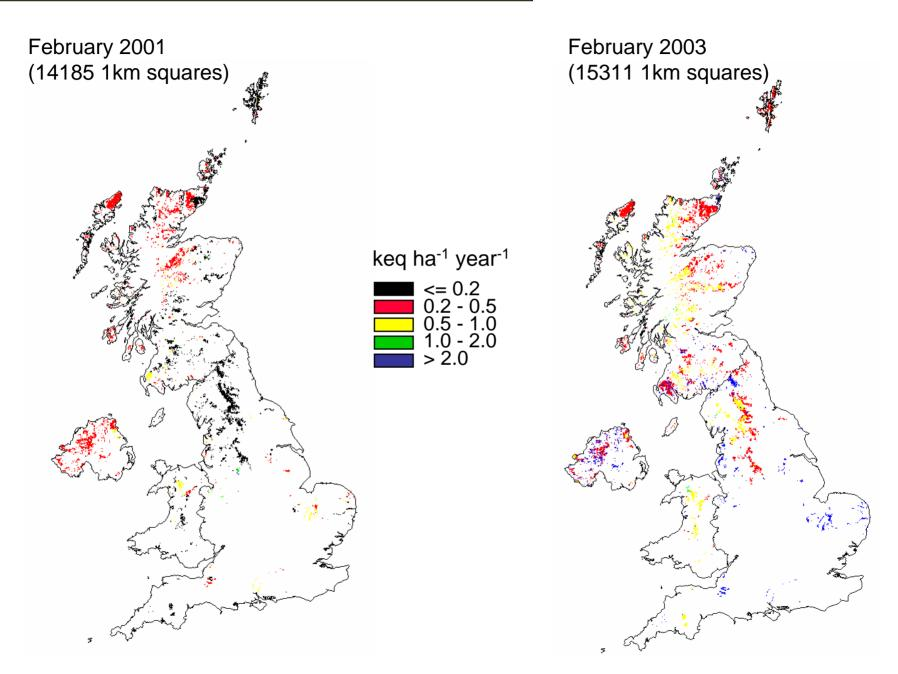
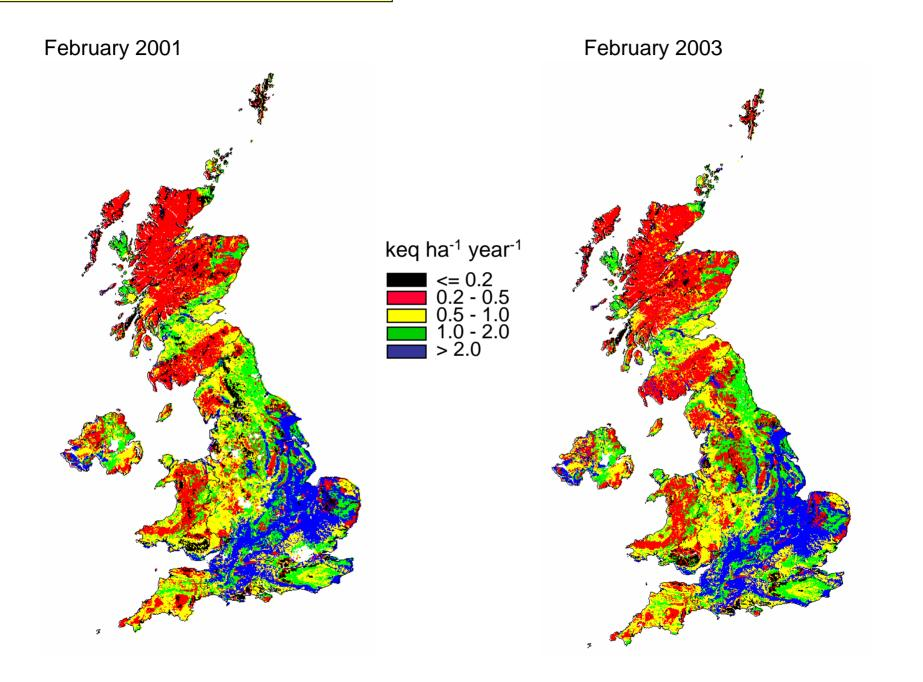


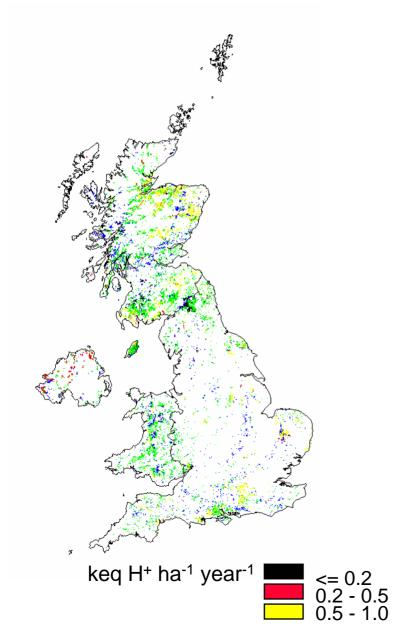
Figure 8.7



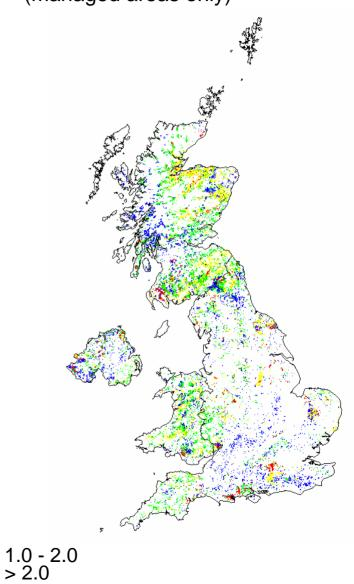




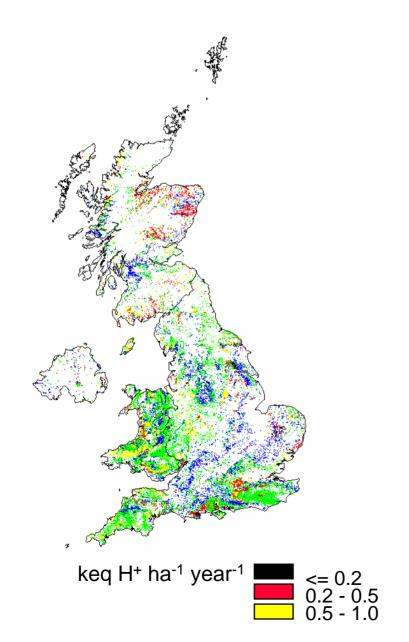
2001: Coniferous woodland ecosystem



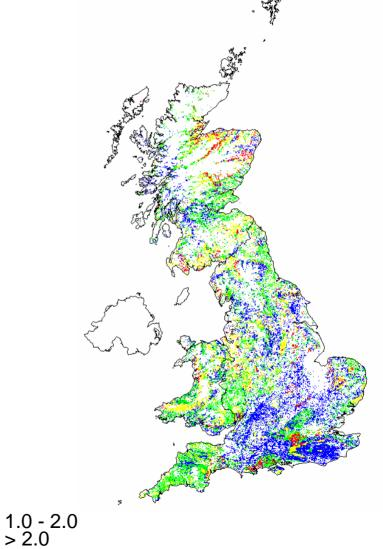
2003: Coniferous woodland broad habitat (managed areas only)

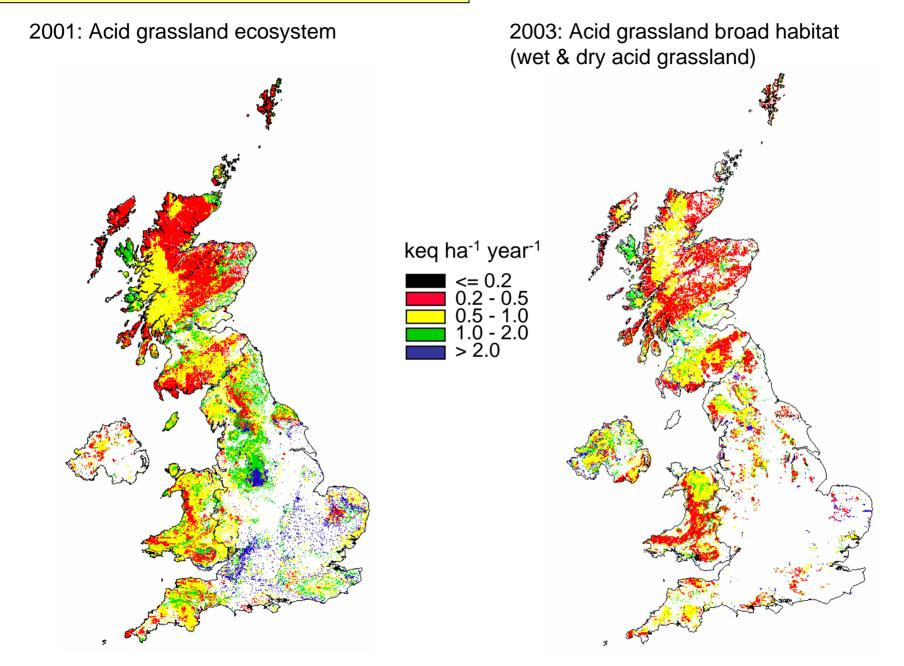


2001: Deciduous woodland ecosystem



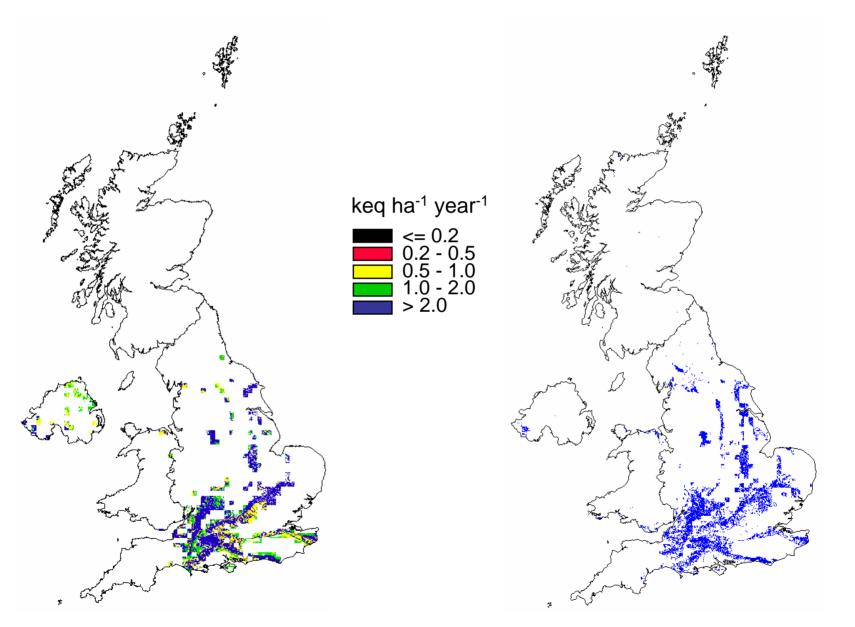
2003: Broadleaved, mixed & yew woodland broad habitat (managed broadleaved woodland only)





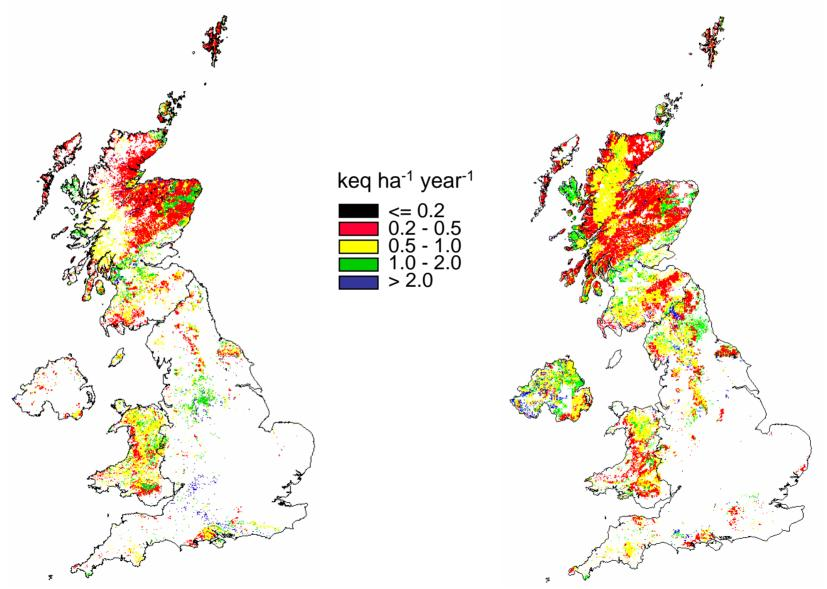
2001: Calcareous grassland ecosystem

2003: Calcareous grassland broad habitat



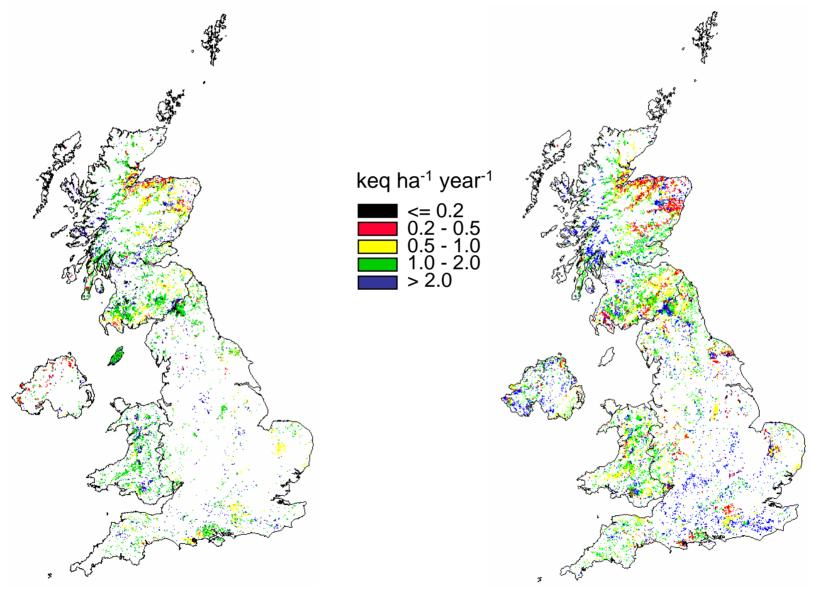
2001: Heathland ecosystem

2003: Dwarf shrub heath broad habitat (wet & dry dwarf shrub heath)

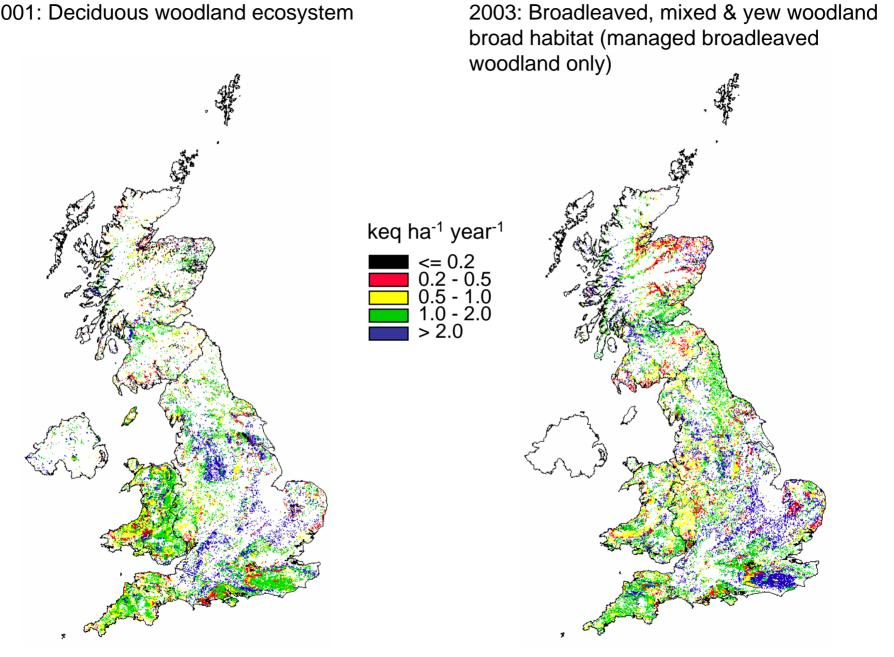


2001: Coniferous woodland ecosystem

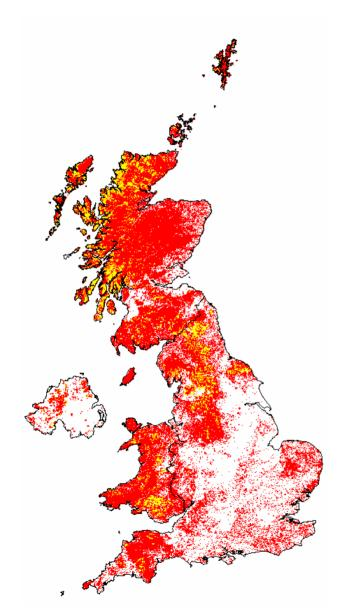
2003: Coniferous woodland broad habitat (managed areas only)



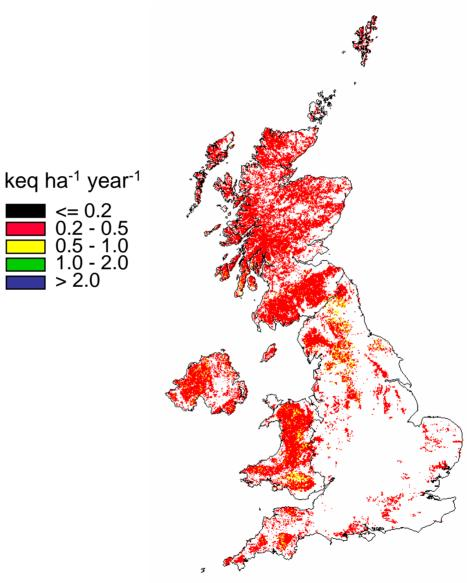
2001: Deciduous woodland ecosystem



2001: Acid grassland ecosystem

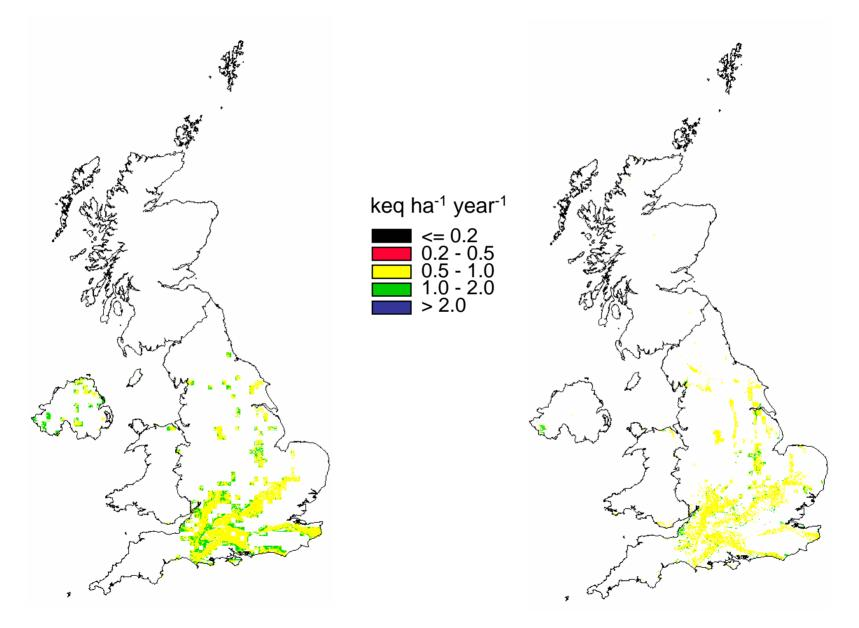


2003: Acid grassland broad habitat (wet & dry acid grassland)

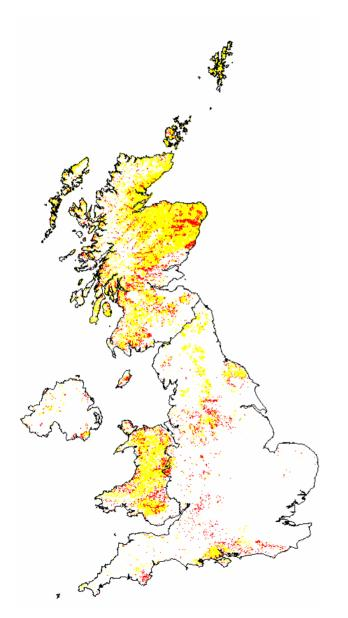


2001: Calcareous grassland ecosystem

2003: Calcareous grassland broad habitat



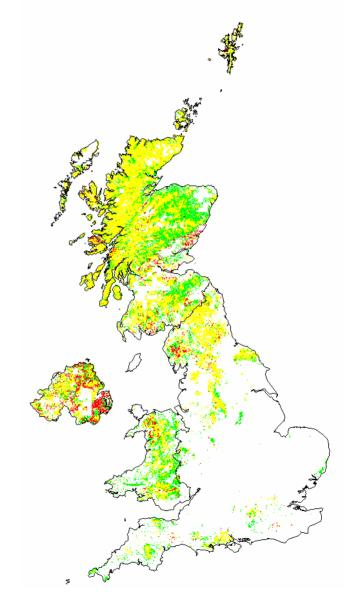
2001: Heathland ecosystem



2003: Dwarf shrub heath broad habitat (wet & dry dwarf shrub heath)

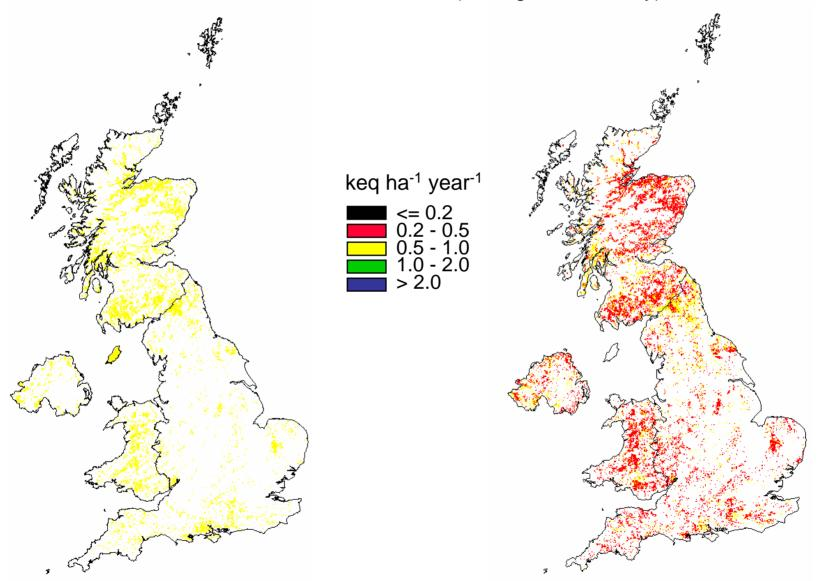
keq ha-1 year-1

<= 0.2 0.2 - 0.5 0.5 - 1.0 1.0 - 2.0 > 2.0

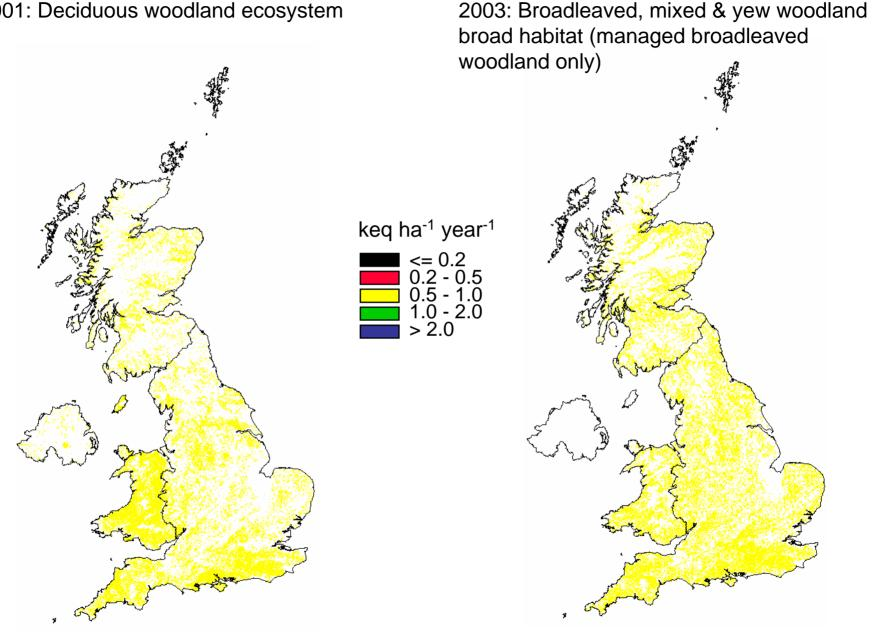


2001: Coniferous woodland ecosystem

2003: Coniferous woodland broad habitat (managed areas only)

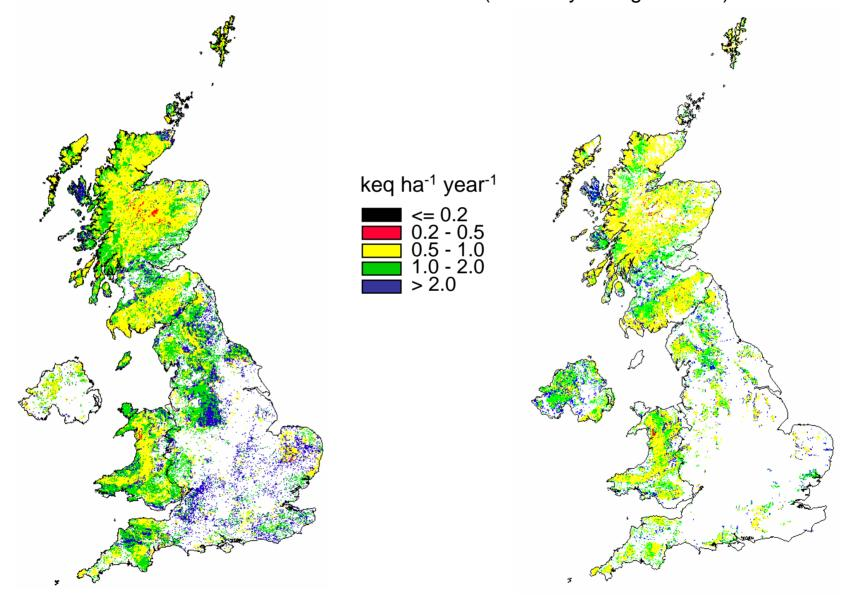


2001: Deciduous woodland ecosystem



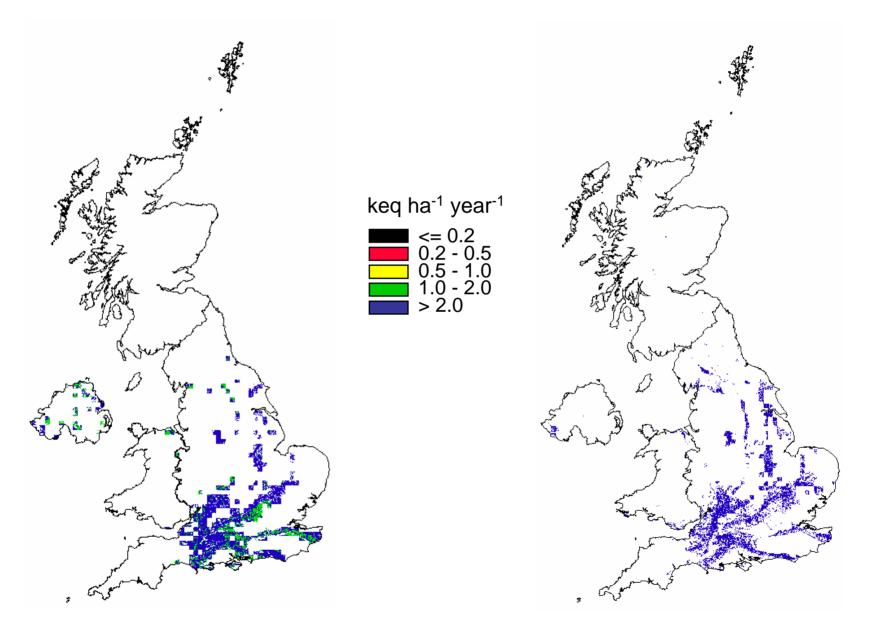
2001: Acid grassland ecosystem

2003: Acid grassland broad habitat (wet & dry acid grassland)



2001: Calcareous grassland ecosystem

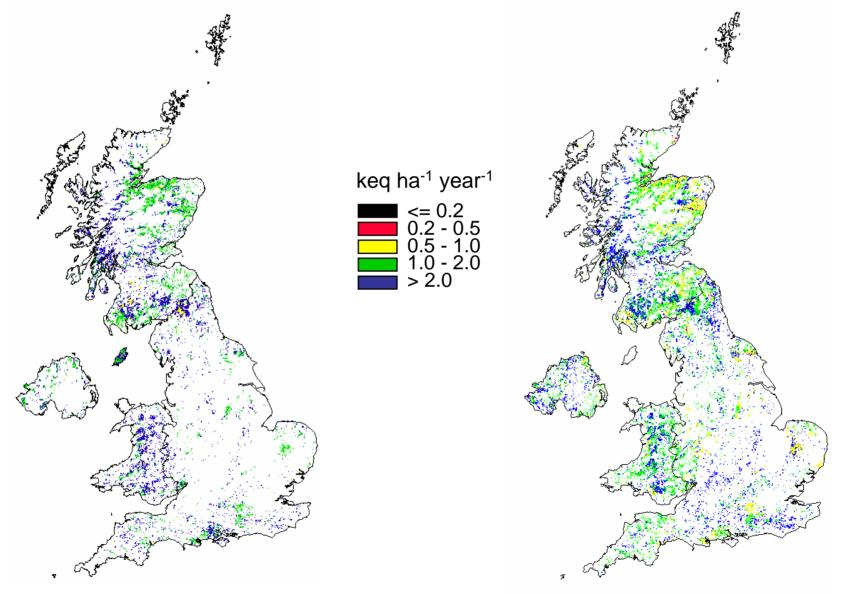
2003: Calcareous grassland broad habitat



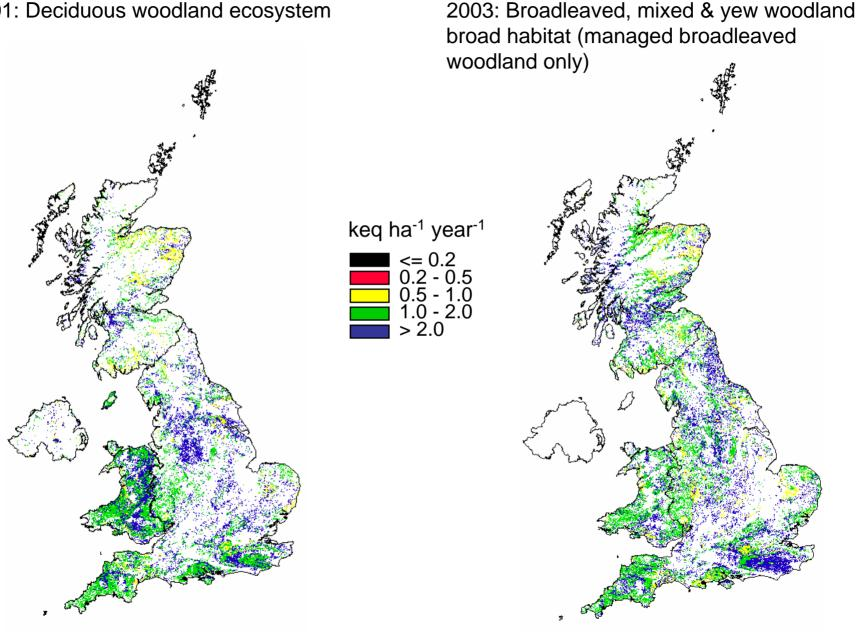
2001: Heathland ecosystem 2003: Dwarf shrub heath broad habitat (wet & dry dwarf shrub heath) keq ha-1 year-1 <= 0.2 0.2 - 0.5 0.5 - 1.0 1.0 - 2.0 > 2.0

2001: Coniferous woodland ecosystem

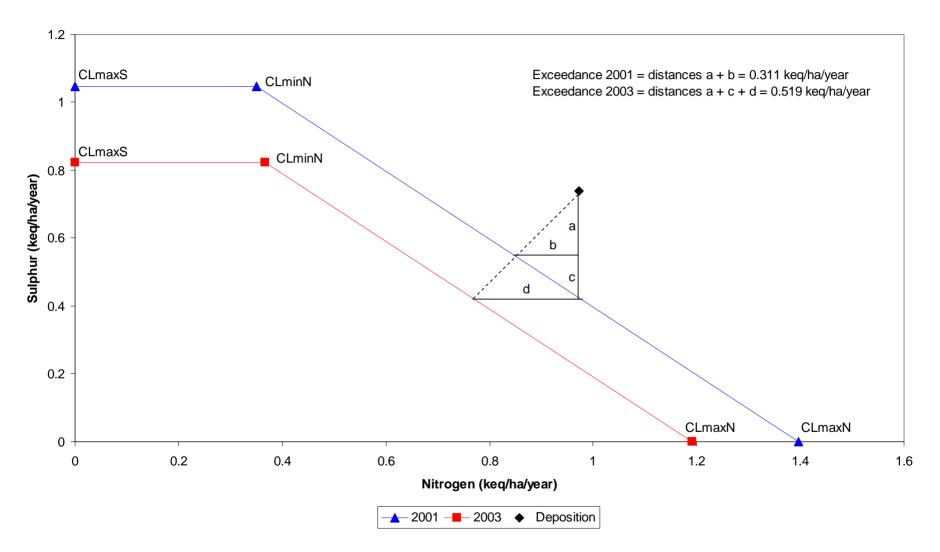
2003: Coniferous woodland broad habitat (managed areas only)



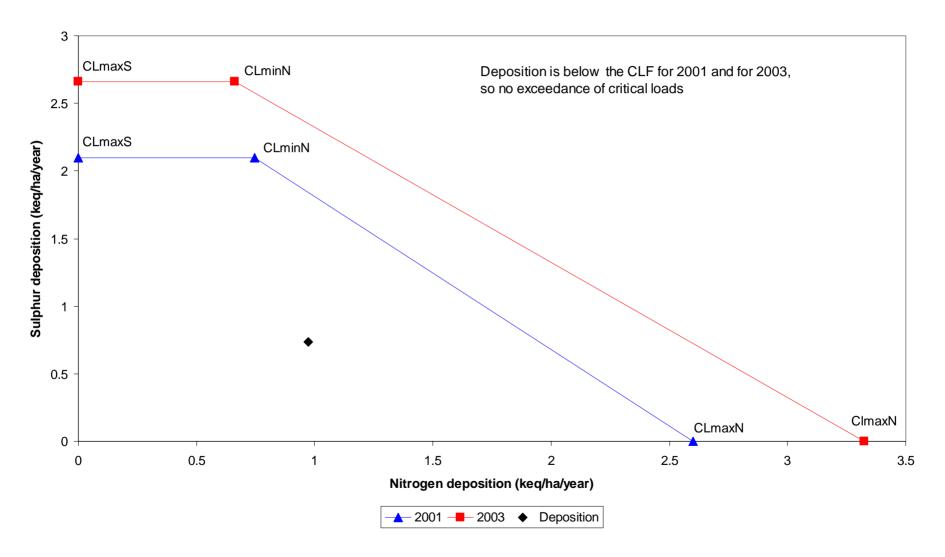
2001: Deciduous woodland ecosystem

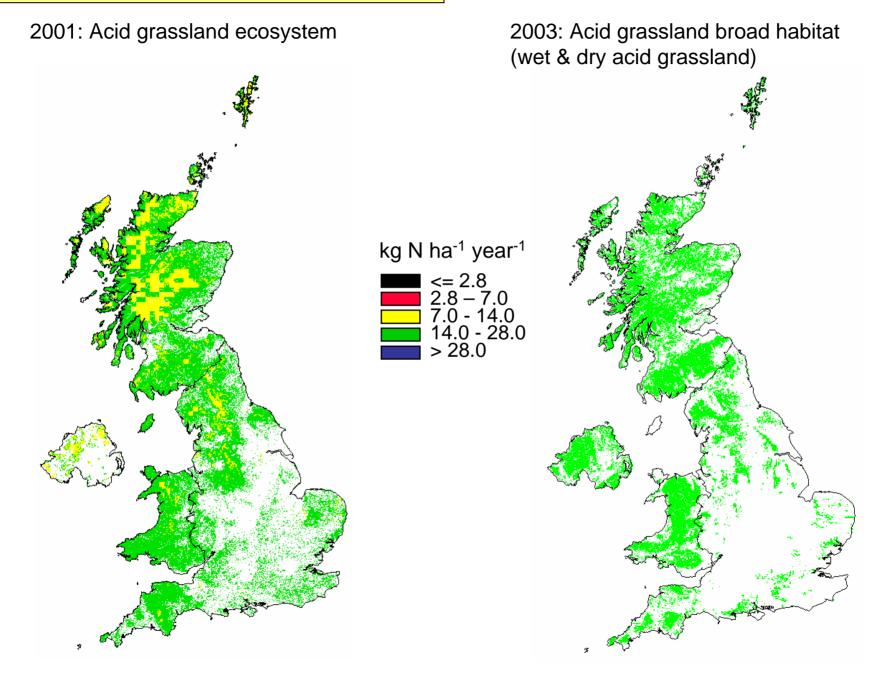


## **CLF** for acid grassland



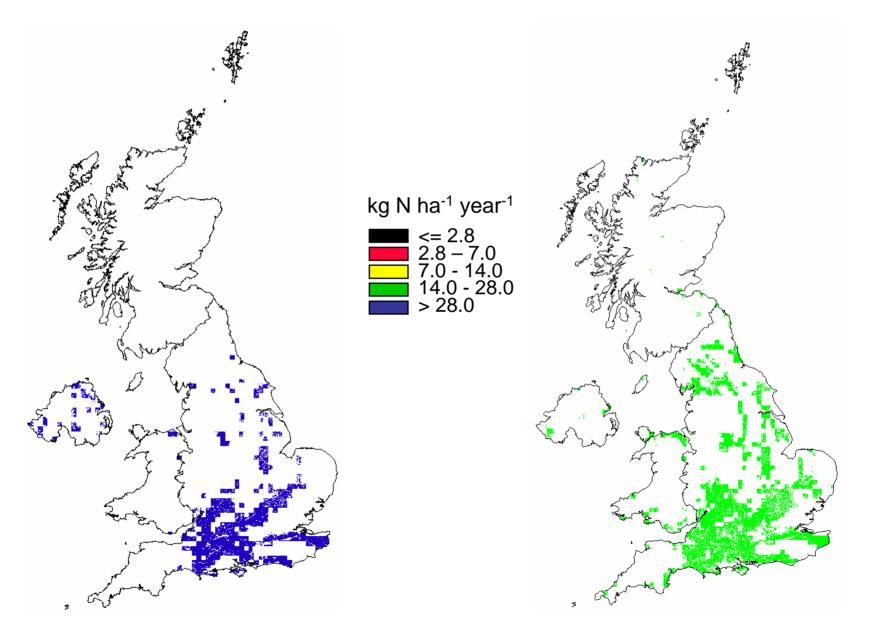
## CLF for managed broadleaved woodland

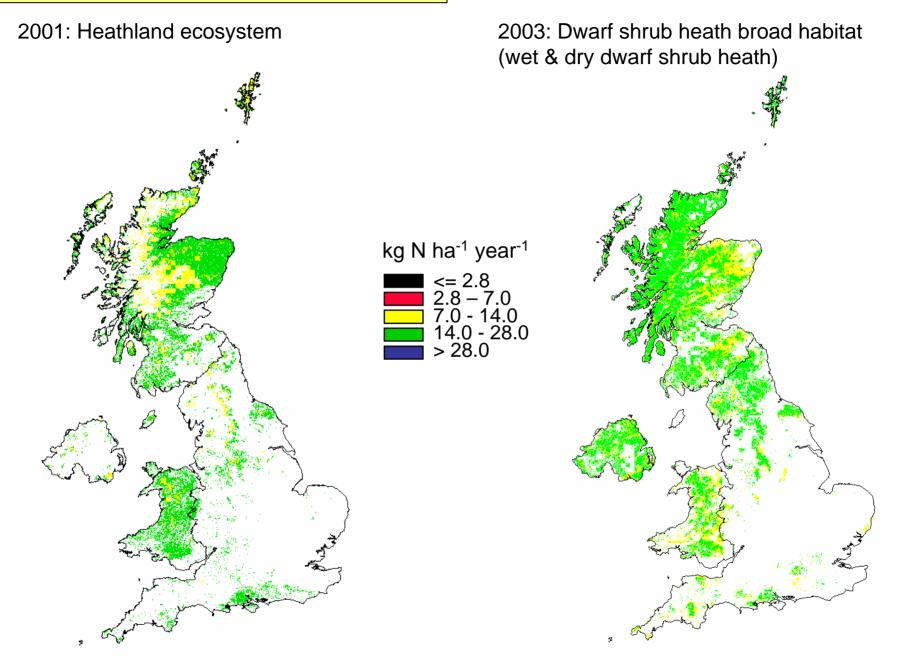




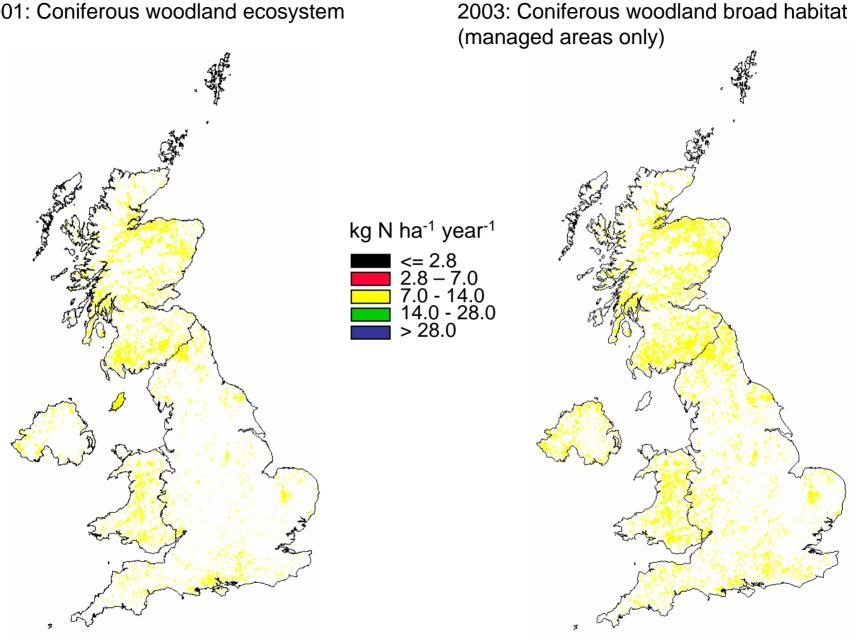
2001: Calcareous grassland ecosystem

2003: Calcareous grassland broad habitat





2001: Coniferous woodland ecosystem



2001: Deciduous woodland ecosystem

